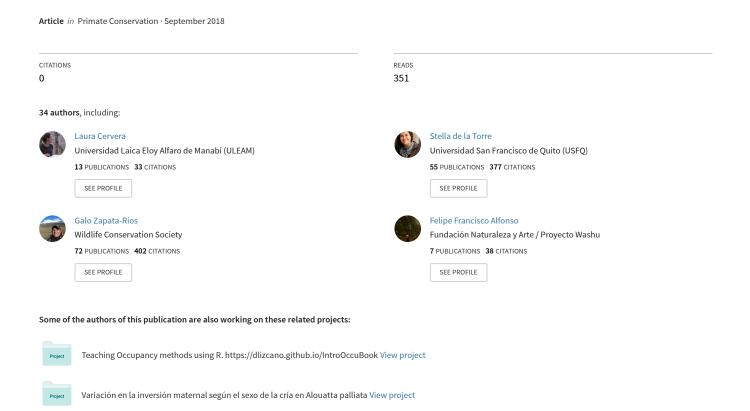
Working Together Towards One Goal: Results of the First Primate Census in Western Ecuador



Working Together Towards One Goal: Results of the First Primate Census in Western Ecuador

Laura Cervera^{1,2,3}, Stella de la Torre^{4,1,2}, Galo Zapata-Ríos^{5,2}, Felipe Alfonso-Cortés^{6,1}, Sara Álvarez-Solas^{7,1,2,3}, Olivia Crowe⁴, Rubén Cueva⁵, Amalia de la Torre^{4,8}, Irene Duch-Latorre^{4,9}, María Fernanda-Solórzano^{10,1,2}, Nathalia Fuentes^{6,1}, Daniela Larriva⁴, David Maila¹¹, David Mantilla⁶, Ana Mariscal¹¹, Carmen Mariscal¹¹, Edison Molina⁵, Mauricio Morales¹⁰, Citlalli Morelos-Juárez^{12,1}, Viviana Narváez-Ruano^{5,2}, Adrián Naveda-Rodríguez⁵, Jaime Palacios⁵, Lucas Ramis⁷, Esteban Rivera⁶, Alejandro Rubio⁴, Jaime A. Salas¹³, Diana Sulca¹⁰, Andrea Tapia¹², Marcela Toapanta¹¹, Erika Troya⁴, Sylvana Urbina^{6,1}, Victor Utreras^{10,2}, Daniel A. Velarde-Garcêz⁴ and Oscar A. Veloz^{7,14}

¹Grupo de Estudio de Primates del Ecuador, Quito, Ecuador
²Asociación Ecuatoriana de Mastozoología, Quito, Ecuador
³Asociación Española de Primatología, Girona, España
¹Universidad San Francisco de Quito, Quito, Ecuador
⁵Wildlife Conservation Society - Ecuador Program, Quito, Ecuador
⁵Proyecto Washu, Fundación Naturaleza y Arte, Quito, Ecuador
¹Universidad Regional Amazónica Ikiam, Tena, Ecuador
⁵Instituto de Neuroetología, Universidad Veracruzana, Mexico
⁰Universitat Autònoma de Barcelona, Cerdanyola del Vallès, Spain
¹⁰Proyecto Paisajes - Vida Silvestre, Dirección Nacional de Biodiversidad, Ministerio del Ambiente del Ecuador, Quito, Ecuador
¹¹Bosque Protector Cambugán y Paso Alto, Fundación Cambugán
¹²Reserva de los Monos Araña Tesoro Escondido – Fundación de Conservación Jocotoco
¹³Universidad de Guayaquil, Facultad de Ciencias Naturales, Guayaquil, Ecuador
¹⁴Universidad Técnica Particular de Loja, Loja, Ecuador

Abstract: Effective conservation strategies need to be created based on accurate and updated data on the distribution and conservation status of the species of concern. Not surprisingly, the most diverse countries which are currently facing the greater threats, tend to be those with the greatest lack of information. This is the case for Ecuador, where deforestation rates have been extremely severe, especially in the coastal region, where less than 10% of its original forest cover remains. Given the fact that primates rely on habitat connectivity for their survival, it is crucial to understand the impact of threats to their populations. To obtain data on the current distribution of the four primates known to inhabit western Ecuador, several organizations worked together to conduct the first primate census in coastal Ecuador from October 2016 to March 2017. Teams of 2–5 people walked existing trails and recorded both visual and auditory detections. We also conducted semi-structured interviews to members of local communities to complement field data. We surveyed 83 locations, and recorded 260 independent detections, along more than 300 km of trails, The four species known to occur in the region were detected: the Ecuadorian mantled howler *Alouatta palliata aequatorialis*; the Brown-headed Spider Monkey *Ateles fusciceps*; the Ecuadorian White-fronted Capuchin *Cebus aequatorialis*, and the Colombian White-faced Capuchin *Cebus capucinus capucinus*. Two other species, *Aotus* sp. and *Saimiri* sp., were mentioned during the interviews. This project is a clear example of what can be achieved when different organizations unify their efforts towards a single goal that provides the basis for future research, and suggests specific conservation measures to improve the conservation status of the primates.

Key words: Collaborative work, conservation, endangered, hotspot, survey, threats

Introduction

Strategic conservation actions should be designed and implemented on the basis of updated and precise data on the distribution and conservation status of wildlife species. To increase their effectiveness, efforts should focus on critically endangered species in areas with both high biodiversity and high disturbance (Jack and Campos 2012; Agostini et al. 2015). Western Ecuador is part of the Chocó-Darien-Western Ecuador Hotspot, a region that is species rich with numerous endemics (Myers et al. 2000; Mittermeier and Rylands 2017) but amongst the most threatened tropical forests on Earth (WWF 2015). Information on the conservation status of even well-known species is scarce (de la Torre 2012). Deforestation for agriculture is the principal threat (Mosandl et al. 2008) due to the fertile soils, availability of water, and suitable topography. A land reform act promoted the colonization of "non-productive" lands during the 1980s (Dodson and Gentry 1991; Sierra 2001; Viteri-Diaz 2007; Mosandl et al. 2008). Deforestation has greatly affected Ecuador for decades, and from 2000-2010 the country suffered the highest deforestation rate in South America (Mosandl et al. 2008; Gonzalez-Jaramillo 2016). Forest loss and fragmentation have been especially severe in the coastal region since the mid-twentieth century, where an estimated 72% of the original forest cover has been converted for other uses, and there are no indications that deforestation will be curbed in the near future (Ecuador 2012; Sierra 2013; Gonzalez-Jaramillo 2016).

Awareness of the problem and efforts to conserve the forests of western Ecuador have, however, increased over the last decades. Natural disasters such as the earthquake of April 2016 caused widespread damage to the forests because of landslides, and besides increased the pressure on natural resources through the need for raw materials to rebuild infrastructure, threatening even more the fragile natural balance of the area. This pattern of forest loss and degradation has been previously shown in other countries where similar natural disasters have taken place (Viña et al. 2011). Mining is also a threat for wildlife as it has both short- and long-term effects on forest cover by polluting water sources and removing the soil, affecting plant and animal populations and slowing tree regeneration (Peterson and Heemskerk 2001; Estrada et al. 2017; ARCOM 2017). Mining is associated with bushmeat hunting, endangering further the survival of large mammals such as primates (Peterson and Heemskerk 2001; Estrada et al. 2017).

Besides direct loss, deforestation has an indirect effect on the fauna as it modifies the structure and functions of the ecosystems (Gouveia *et al.* 2015; Rocha-Santos *et al.* 2016). Primates rely on habitat connectivity for locomotion, feeding, and dispersal (Benchimol and Peres 2014; da Silva 2015), and are severely affected by habitat loss and fragmentation to the extent that they lead to isolation and local extinctions (Hilário *et al.* 2017). Hunting for both subsistence and profit directly impacts primate populations in Ecuador, especially

of the larger species, such as the Ecuadorian brown-headed spider monkey *Ateles fusciceps* (see Tirira 2011).

The most recent assessment of the conservation status of the Neotropical primates, reported that 36% of the species are threatened due to human activities (Estrada *et al.* 2017). Despite this, the Neotropics is the region least studied when comparing published articles (from 1965 to 2016) on individual primate species. Only about 16% of the studies carried out in the last 51 years have focused on Neotropical primates, in contrast to 36% focusing on African primates, and 48% on Asian primates (Estrada *et al.* 2017). These numbers highlight the need for accurate information on Neotropical primate species and subspecies to better understand their current situation.

There are currently 21 primate species and subspecies in Ecuador (22 if we take into account the equatorial saki Pithecia aequatorialis) (Tirira 2017). Four of them occur west of the Andes (Ecuadorian White-fronted Capuchin Cebus aequatorialis, Colombian White-faced Capuchin Cebus capucinus capucinus, Ecuadorian Mantled Howler Alouatta palliata aequatorialis, and the Brown-headed Spider Monkey Ateles fusciceps) (de la Torre 2012), and are among the six most threatened in Ecuador (Cervera et al. 2017). Two that are endemic to the region, Cebus aequatorialis and Ateles fusciceps, are Critically Endangered, and A. fusciceps is one of the 25 most endangered primate species worldwide (Schwitzer et al. 2017), emphasizing the importance of preserving the remaining forests there. Although there have been some studies pertinent to our understanding of the threats and population status of these primates, differing methodologies make it difficult to make comparisons, over time or between populations (for example, Peck et al. 2011; Arcos et al. 2013; Mata et al. 2015; Cervera and Griffith 2016; Hurtado et al. 2016; Morelos-Juarez 2016).

In an effort to overcome these difficulties, public and private organizations, including the Ministry of Environment of Ecuador, got together to conduct the first primate census in western Ecuador using a standardized methodology to obtain updated information on the distribution and demography of the primate species in the region. This effort resulted in a baseline for population monitoring, and provided inputs for designing conservation actions, including the identification of potential areas for protection.

Methods

The primate surveys were conducted in protected and unprotected areas along western Ecuador (Fig. 1). Western Ecuador has an area of approximately 80,000 km², and is limited by the Pacific Ocean to the west and the Andes to the east. Field work was conducted from October 2016 to March 2017 by a group of researchers, students and local guides who had been previously trained in survey techniques, directly or with the use of a video that we created (https://vimeo.com/163574453). To ensure the correct identification of the different species, we provided pictures highlighting the distinctive morphological characteristics of each species as well

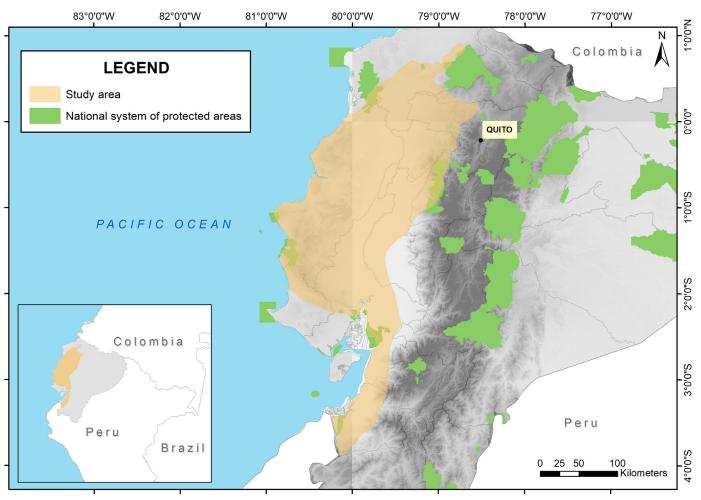


Figure 1. Area covered during this study (October 2016 – March 2017) in western Ecuador.

as differences between sexes and age classes for demography description purposes. We included pictures of other species that have been reported as present in the coastal region by local people, but to date not been officially recorded there—the squirrel monkey (*Saimiri* sp.) and night monkey (*Aotus* sp.).

Considering the ecological differences of the four species under study, the variety of conditions in each area, and the resources required to cover such an extended region, we decided to apply a methodology that would generate reliable data at a minimum cost. Teams of 2-5 observers walked existing trails to minimize the impact of our presence on the habitat. Surveys were carried out in the morning (06:30–11:00) and afternoon (15:30-17:30) (Agostini et al. 2012). Trails walked in the morning session were avoided in the afternoon session. We mapped each trail with a GPS, and every time we saw a group, we recorded the time, GPS coordinates, species, the number of individuals, and group composition (Peres 1999; Nekaris and Jayewardene 2004; Campbell et al. 2016). We also registered calls of groups that we were unable to see. Researchers walked the trails at an average speed of 1 km/hr. Given that we were not aiming to estimate population density, but rather to gather the maximum amount of presence/ absence data, the choice of survey localities was assisted by accounts of previous reports of the species in published and

unpublished reports, and we also took into account reports of local people in specific areas (for example, Gavilanez-Endara 2006; Baird 2007; Cueva 2008; Estévez-Noboa 2009; Cueva and Pozo 2010; Peck *et al.* 2011; Jack and Campos 2012; Tapia-Arboleda 2014; Cervera *et al.* 2015; Cervera and Griffith 2016). We surveyed all terrestrial protected areas of the national system.

In addition to the data registered in the field, we conducted semi-structured interviews with members of the local communities close to the survey points. To assess the respondents' ability to distinguish between the different species, we asked them to describe the species they mentioned. Information on how many species they knew to occur in the area as well as the frequency with which they saw them was also obtained. In order to assess the local communities' perceptions about conserving wildlife and primates, we asked them which were the main uses of the species in the area (ecotourism, as food, or as pets, or "no use").

Results

We visited 83 localities in 13 provinces (55 localities in public and private protected areas and 28 in unprotected areas). When combining all localities visited, the resulting area covered was estimated to be 60,000 km², with 312 km

Table 1. Average (Mean) group size and group composition with standard deviation (SD) and sample size (n) in the four primate species found during the census in western Ecuador from October 2016 to March 2017.

| | A. palliata | | A. fusciceps | | C. aequatorialis | | C. capucinus | |
|-----------------|-------------|----|--------------|----|------------------|----|--------------|---|
| | Mean±SD | n | Mean±SD | n | Mean±SD | n | Mean±SD | N |
| Group size | 6±4.8 | 72 | 4.6±4.2 | 25 | 9.4±5.7 | 10 | 10.5±4.5 | 4 |
| Males | 2.1±2.2 | 52 | 2.2±1.6 | 14 | 3.3±2.3 | 7 | 3.3±3.2 | 3 |
| Females | 3.2±2.7 | 62 | 2.5±2.2 | 21 | 2.3±1.7 | 9 | 3.7±2.1 | 3 |
| Juveniles | 2±1.5 | 27 | 1.5±0.7 | 10 | 3.3±2 | 8 | 1.5±0.7 | 2 |
| Infants | 1.5±1 | 28 | 1±0 | 8 | 1±0 | 5 | 2 | 1 |
| Male:Female | 1.5 | | 1.1 | | 0.7 | | 1.1 | |
| Female:Immature | 1.1 | | 1 | | 1.9 | | 0.9 | |

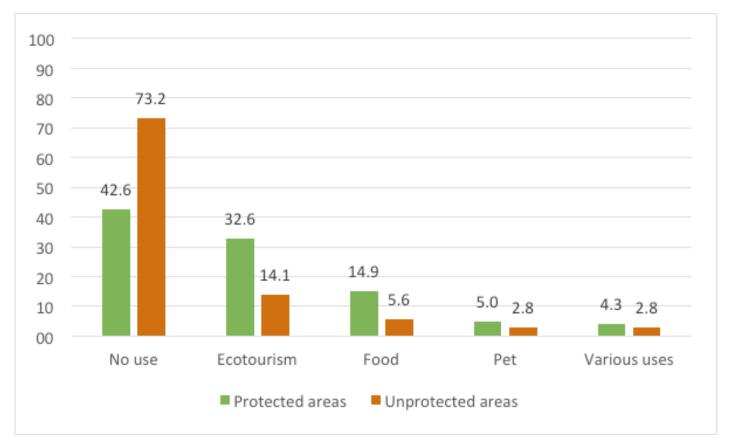


Figure 2. Results of the question regarding the use of primates in local communities according to the interviews conducted in western Ecuador from October 2016 to March 2017 (n = 227).western Ecuador from October 2016 to March 2017.

of survey effort in 1,305 survey hours. We registered a total of 260 independent encounters (including visual detections and vocalizations), 127 (49%) of which were inside protected areas and 133 (51%) outside. The four primates previously known to occur in the coastal region were confirmed, and reports of two additional species (squirrel monkey and night monkey) were mentioned in interviews. *Alouatta palliata* was the most frequently detected and most widely distributed species with 208 records (72 visual and 136 auditory), followed by *A. fusciceps* with 34 encounters (25 visual and nine auditory). We registered *C. aequatorialis* 13 times (10 visual and three auditory), and *C. capucinus* was the least frequently recorded with only five records (four visual and one auditory).

Mean group size and group composition varied among species: the largest mean group size was recorded for *C. capucinus*, and the smallest mean group size was recorded for *A. fusciceps* (Table 1). The results presented in the following table should be taken with caution, due to the wide variation in the data. The number of males recorded in *A. palliata* groups, for example, ranged from 1 to 11, and thus the standard deviation was greater than the average.

We conducted 227 interviews of members of local communities around the locations we surveyed. Ninety percent of the respondents confirmed that at least one primate species was present in the area, and 83% of them reported seeing monkeys within the last six months. Two or three species

of primates were reported for 76% of the localities. When enquiring about the main use of primates in their area, most did not identify anything specific. This answer of "no-use" was more frequent, however, in unprotected areas compared to protected areas (Fig. 2). Respondents were more likely to report ecotourism as the main use of primates in protected areas (32.6%) compared to unprotected ones (14.1%). To a lesser extent, primates were considered as food and or as pets both inside and outside of protected areas (Fig. 2).

Discussion

The results of this study are the first effort to obtain updated information on the current distribution and demographics of primates in western Ecuador, applying a standardized methodology over a large area. This study allows for a reliable comparison of the results for four of the six most threatened primates of Ecuador. The two species of the genus *Cebus* had the largest group sizes, with *C. aequatorialis* forming slightly smaller groups than the average reported by Jack and Campos (2012), which can be explained by the difference

in the number of encounters (11 in this study vs. 115 in Jack and Campos 2012). In the case of *A. palliata*, group size is also in the lower range reported in other studies in western Ecuador (for example, Cervera *et al.* 2015). *Ateles fusciceps* had the smallest mean group size. Group sizes reported for this species may reflect its fission-fusion social system (Aureli *et al.* 2008). Solitary individuals were recorded for this species and *A. palliata*.

Given the short amount of time spent in each locality, the probability of encountering all the species present in any given area was low, yet we were able to cover a large number of sites, allowing us to confirm and expand the known distribution of the species. *Alouatta palliata* was detected in almost all localities visited, presenting the widest distribution of all four species (Fig. 3A). We were also able to record *A. fusciceps* in the recently described population in Flavio Alfaro (Cervera and Griffith 2016) and reported this species in sites in Esmeraldas Province, in the north of the country (Fig. 3B). We recorded *C. aequatorialis* north of the Río Guayllabamba, which extends the range previously reported for this species (Tirira 2017) (Fig. 3C). Although the linear distance

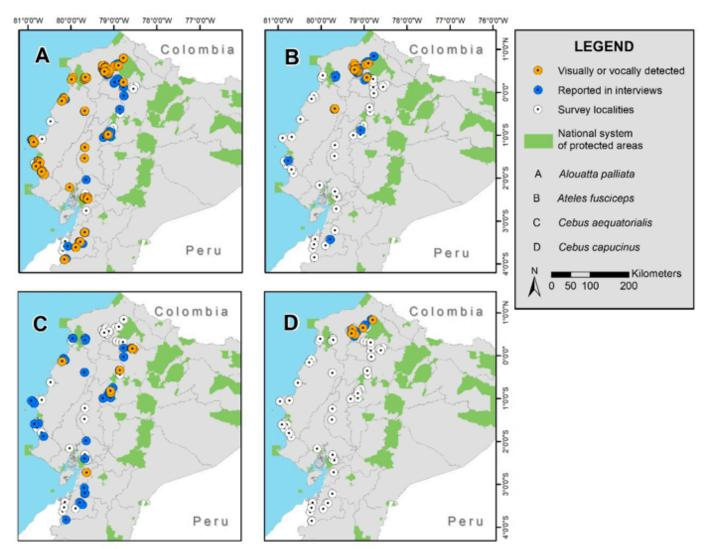


Figure 3. Location of surveys during the census (in white) with confirmed visual or auditory presence (in orange) and species reported in interviews (in blue) for the four officially reported species (A-D). (October 2016 to March 2017, N = 83 surveys, 227 interviews).

between this sighting and the northernmost point of its previously known distribution is small, the importance resides in the fact of recording the species north of what was thought to be a geographical barrier for this species. This finding points to the need to conduct further research to establish the new geographical boundary of its distribution and to explore the potential sympatry between this species and *C. capucinus*. *Cebus capucinus* had the most restricted distribution, in the north of the province of Esmeraldas (Fig. 3D), with very few detections, highlighting the need to conduct further studies on this species to assess its conservation status and define the conservation actions needed.

Analyzing the reported distributions of the species (Fig. 3 A-D), it is evident that there are areas in the north of the country, in the province of Esmeraldas, where three of the four species are present. These areas are currently not included in the national system of protected areas. Equally important, in the province of Manabí, the Flavio Alfaro region also registered the presence of three primate species, two of which are Critically Endangered: *A. fusciceps* and *C. aequatorialis*. Both areas should be surveyed more exhaustively in future censuses. Protected areas should be created for a proper land-scape management in order to ensure the survival of both species.

Despite current threats in the coastal region (including deforestation, mining and expansion of the agricultural frontier), only 15% of its area is officially protected under the national system of protected areas, compared with 26% in the Amazon region. The results generated in this study should be used to identify key areas that demand an official protected status to ensure the survival of the most vulnerable species such as the Critically Endangered A. fusciceps and C. aequatorialis. The widespread habitat loss and fragmentation that western Ecuador has suffered makes preserving the remaining patches of old-growth forest, and establishing functional corridors between those remnants, a major priority to ensure the natural dispersal and the viability of the primate populations there. Monitoring primate populations should be part of the activities conducted in all protected areas in Ecuador to evaluate potential population declines (Plumptre and Cox 2006). An example of the applicability of the results of this study is the vulnerability analysis we conducted to identify which factors are having the most impact on A. palliata (Duch-Latoree et al. 2018).

Local knowledge has proven to be a key tool complementing field data (Starr et al. 2011) and provides new information on otherwise unknown locations of primate populations. In our study, the results obtained from the interviews were crucial to confirm the presence of all species in areas where researchers could not detect them due to time constraints. Independent respondents in more than one location reported the presence of squirrel monkeys and night monkeys, although reports of the latter should be taken with caution, as arboreal species such as the olingo (Bassaricyon gabbii) and kinkajou (Potos flavius) can easily be mistaken with night monkeys. Conservation efforts should focus on

conservation education programs to increase knowledge and awareness of the plight of Endangered primates, and eventually to ensure the veracity and validity of local knowledge (Feilen *et al.* 2018). Nevertheless, we firmly believe that local knowledge (particularly of hunters and ex-hunters) is of great importance and can provide the basis for future surveys where species reported in the interviews were not detected in the surveys. We intend to carry out these surveys each year using the results of the previous year to identify the locations where more effort is required. In the mid- to long term, we expect resulting data will allow us to assess the conservation status and resilience of the different species to anthropogenic disturbance.

This first primate census is an example of what can be achieved when the Ministry of Environment of Ecuador, universities and NGO's work together towards one goal—obtaining information on the primate species of western Ecuador. The use of a standardized methodology was a key factor to optimize economic, logistical and human efforts to cover a large area. We believe this approach should be considered when developing new surveys in other regions in the country and elsewhere, to facilitate the comparison of results and the design of effective conservation actions.

Only if conservation action plans are based on updated distribution data, will we be able to identify current key areas where conservation measures are needed. Our proposal of protecting new areas in the north of the province of Esmeraldas and in the province of Manabí is the direct application of the information generated in this census. Considering the rapid habitat destruction that the four primate species are facing, it is crucial to take immediate actions to ensure their survival in western Ecuador. Programs focusing on controlling illegal activities inside protected areas need to be implemented to decrease selective logging and hunting. Additionally, involving members of the local communities in primate participatory monitoring and increasing environmental education could have a direct effect on the people's perceptions, and potentially improve primate conservation.

Acknowledgments

This work was possible thanks to the Ministry of Environment of Ecuador through its project: "Advancing Landscape Approaches in Ecuador's National Protected Area System to Improve Conservation of Globally Endangered Wildlife" (Project ID 00086648) funded by Global Environmental Facility and United Nations Development Programme. Financial support was provided by Conservation International (Primate Action Fund grant #6000732) and the Universidad San Francisco de Quito. We are grateful to all the people that directly or indirectly participated in this project. Diana Troya greatly helped us with the production of the video with the project methodology. We thank the local communities throughout western Ecuador for their support in allowing us to interview them and their help with the surveys.

Literature Cited

- Agostini, I., E. Pizzio, C. De Angelo and M. S. Di Bitetti. 2015. Population status of primates in the Atlantic Forest of Argentina. *Int. J. Primatol.* 36: 244–258.
- Arcos, R., A. Ruiz, M. Altamirano and L. H. Albuja-Viteri. 2013. Uso del estrato vertical por el mono aullador (*Alouatta palliata*) (Primates: Atelidae) en un bosque subtropical del Noroccidente de Ecuador. *Boletín Técnico* 8–9: 58–73.
- ARCOM. 2017. Catastro Minero. Agencia de Regulación y Control Minero. Website: http://geo.controlminero.gob.ec:1026/geo_visor/. Downloaded 20 January 2018.
- Baird, A. 2007. RAPID Development of Playback for Rapid Population Assessment of the Critically Endangered Brown-headed Spider Monkey (*Ateles fusciceps*) in Ecuador. MSc thesis, Oxford Brookes University, Oxford.
- Benchimol, M. and C. A. Peres. 2014. Predicting primate local extinctions within "real-world" forest fragments: a pan-neotropical analysis. *Am. J. Primatol.* 76: 289–302.
- Campbell, G., J. Head and J. Junker. 2016. Primate abundance and distribution: background concepts and methods. In: *An Introduction to Primate Conservation*, S. A. Wich and A. J. Marshall (eds.), pp.79–104. Oxford University Press, Oxford, UK.
- Cervera, L. and D. M. Griffith. 2016. New population and range extension of the Critically Endangered Ecuadorian brown-headed spider monkey (*Ateles fusciceps fusciceps*) in western Ecuador. *Trop. Conserv. Science* 9(1): 167–177.
- Cervera, L., D. J. Lizcano, D. G. Tirira and G. Donati. 2015. Surveying two Endangered primate species (*Alouatta palliata aequatorialis* and *Cebus aequatorialis*) in the Pacoche Marine and Coastal Wildlife Refuge, West Ecuador. *Int. J. Primatol.* 36: 933–947.
- Cuarón, A. D., A. Shedden, E. Rodríguez-Luna, P. C. de Grammont and A. Link. 2008. *Ateles fusciceps*. In: *IUCN Red List of Threatened Species* 2008. http://dx.doi.org/10.2305/IUCN.UK.2008.RLTS.T135446A4129010.en. Downloaded 06 February 2018.
- Cueva, X. 2008. Parámetros Demográficos de *Ateles fusci*ceps fusciceps y *Alouatta palliata aequatorialis* en el Noroccidente Ecuatoriano. Bachelor's thesis, Universidad Central del Ecuador, Quito.
- Cervera, L. *et al.* 2017. Conservation Action Plan for Ecuadorian Primates: process and priorities. *Primate Conserv.* (31): 9–15.
- Cueva, X. and W. Pozo. 2010. Densidad y tamaño poblacional efectivo del bracilargo en el Noroccidente ecuatoriano. *Boletín Técnico* 9: 85–97.
- da Silva, L. G., M. C. Ribeiro, E. Hasui, C. A. da Costa and R. G. T. da Cunha. 2015. Patch size, functional isolation, visibility and matrix permeability influences Neotropical primate occurrence within highly fragmented landscapes. *PloS One* 10(2): e0114025.

- de la Torre, S. 2012. Conservation of Neotropical primates: Ecuador—a case study. *Int. Zoo Yearb*. 46: 25–35.
- Dodson, C. H. and A. H. Gentry. 1991. Biological extinction in western Ecuador. *Ann. Missouri. Bot. Gard.* 78: 273–295
- Duch-Latorre, I., S. de la Torre, L. Cervera, G. Zapata-Rios,
 S. Álvarez-Solas, F. Alfonso-Cortés, N. Fuentes and
 V. Utreras. 2017. Mapping Ecuadorian mantled howler
 (Alouatta palliata aequatorialis) in western Ecuador for conservation. Submitted.
- Ecuador, Ministerio del Ambiente. 2012. Línea base de deforestación del Ecuador continental, Quito-Ecuador.
- Estévez-Noboa, M. 2009. Estudio Poblacional y Uso de Hábitat de *Alouatta palliata*, *Ateles fusciceps* y *Cebus capucinus* en el Bosque Protector Los Cedros, Provincia de Imbabura. Bachelor's thesis, Universidad Central del Ecuador, Quito.
- Estrada, A. *et al.* 2017. Impending extinction crisis of the world's primates: why primates matter. *Sci. Adv.* 3(1): e1600946.
- Feilen, L. K., R. R. Guillen, J. Vega and A. Savage. 2018. Developing successful conservation education programs as a means to engage local communities in protecting cotton-top tamarins (*Saguinus oedipus*) in Colombia. *J. Nat. Conserv.* 41: 44–50.
- Gavilanez-Endara, M. M. 2006. Demografía, Actividad y Preferencia de Hábitat de Tres Especies de Primates (*Alouatta palliata*, *Ateles fusciceps* y *Cebus capucinus*) en un Bosque Nublado del Noroccidente Ecuatoriano. Bachelor's thesis, Pontifica Universidad Católica del Ecuador, Quito.
- Gonzalez-Jaramillo, V., A. Fries, R. Rollenbeck, J. Paladines, F. Onate-Valdivieso and J. Bendix. 2016. Assessment of deforestation during the last decades in Ecuador using NOAA-AVHRR satellite data. *Erdkunde* 70(3): 217–235.
- Gouveia, S. F., J. P. Souza-Alves, L. Rattis, R. Dobrovolski, L. Jerusalinsky, R. Beltrão-Mendes and S. F. Ferrari. 2015. Climate and land use changes will degrade the configuration of the landscape for titi monkeys in eastern Brazil. *Glob. Change Biol.* 22: 2003–2012.
- Hilario, R. R., L. Jerusalinsky, S. Santos, R. Beltrão-Mendes and S. F. Ferrari. 2017. A primate at risk in Northeast Brazil: local extinctions of Coimbra Filho's titi (*Callice-bus coimbrai*). *Primates* 58: 343–352.
- Hurtado, C. M., J. Serrano-Villavicencio and V. Pacheco. 2016. Densidad poblacional y conservación de los primates de la Reserva de Biosfera del Noroeste, Tumbes, Perú. Rev. Peru. de Biol. 23(2): 151–158.
- Jack, K. M. and F. A. Campos. 2012. Distribution, abundance, and spatial ecology of the critically endangered Ecuadorian capuchin (*Cebus albifrons aequatorialis*). *Trop. Conserv. Sci* 5(2): 173–191.
- Mata, E. E., S. de la Torre, V. S. Arahana and M. de Lourdes Torres. 2015. Evaluación del nivel de estrés en leoncillos (*Cebuella pygmaea*) mediante la medición de cortisol en heces. *Avances en Ciencias e Ingenierías* 7(2): B24–B29.

- Mittermeier, R. A. and A. B. Rylands. 2017. Biodiversity Hotspots. In: *Encyclopedia of the Anthropocene. Volume 3: Biodiversity*, T. E. Lacher Jr. (ed.), pp.67–75. Elsevier Inc., New York.
- Morelos Juàrez, C. 2016. Conservation of Brown-headed Spider Monkeys (*Ateles fusciceps fusciceps*) in NW Ecuador: Applying an Agent-based Model. Doctoral thesis, University of Sussex, Brighton.
- Mosandl, R., S. Günter, B. Stimm and M. Weber. 2008. Ecuador suffers the highest deforestation rate in South America. In: *Gradients in a Tropical Mountain Ecosystem of Ecuador*, E. Beck, J. Bendix, I. Kottke, F. Makeschin and R. Mosandl (eds.), pp.37–40. Springer, Berlin.
- Myers, N., R. A. Mittermeier, C. G. Mittermeier, G. A. B. da Fonseca and J. Kent. 2000. Biodiversity hotspots for conservation priorities. *Nature* 403: 853–858.
- Nekaris, K. A. I. and J. Jayewardene. 2004. Survey of the slender loris (Primates, Lorisidae Gray, 1821: *Loris tardigradus* Linnaeus, 1758 and *Loris lydekkerianus* Cabrera, 1908) in Sri Lanka. *J. Zool., Lond.* 262(4): 327–338.
- Peck, M., J. Thorn, A. Mariscal, A. Baird, D. Tirira and D. Kniveton. 2011. Focusing conservation efforts for the Critically Endangered brown-headed spider monkey (*Ateles fusciceps*) using remote sensing, modeling, and playback survey methods. *Int. J. Primatol.* 32: 134–148.
- Peres, C. A. 1999. General guidelines for standardizing linetransect surveys of tropical forest primates. *Neotrop. Primates* 7: 11–16.
- Peterson, G. and M. Heemskerk. 2001. Deforestation and forest regeneration following small-scale gold mining in the Amazon: the case of Suriname. *Environ. Conserv.* 28: 117–126.
- Plumptre, A. J. and D. Cox. 2006. Counting primates for conservation: primate surveys in Uganda. *Primates* 47: 65–73.
- Rocha-Santos, L., M. S. Pessoa, C. R. Cassano, D. C. Talora,
 R. L. Orihuela, E. Mariano-Neto, C. M. Morante-Filho,
 D. Faria and E. Cazetta. 2016. The shrinkage of a forest:
 landscape-scale deforestation leading to overall changes in local forest structure. *Biol. Conserv.* 196: 1–9.
- Schwitzer, C., R. A. Mittermeier, A. B. Rylands, F. Chiozza, E. A. Williamson, E. J. Macfe, J. Wallis and A. Cotton, A. (eds.). 2017. *Primates in Peril: The World's 25 Most Endangered Primates 2016–2018*. IUCN SSC Primate Specialist Group (PSG), International Primatological Society (IPS), Conservation International (CI), Arlington, VA, and Bristol Zoological Society, Bristol, UK. 99pp.
- Sierra, R. 2001. The role of domestic timber markets in tropical deforestation and forest degradation in Ecuador: implications for conservation planning and policy. *Ecol. Econ.* 36(2): 327–340.
- Sierra, R. 2013. Patrones y Factores de Deforestación en el Ecuador Continental, 1990-2010, y un Acercamiento a los Próximos 10 años. Conservación Internacional Ecuador y Forest Trends, Quito, Ecuador.
- Starr, C., K. A. I. Nekaris, U. Streicher and L. K. P. Leung. 2011. Field surveys of the Vulnerable pygmy slow loris

- *Nycticebus pygmaeus* using local knowledge in Mondulkiri Province, Cambodia. *Oryx* 45: 135–142.
- Tapia Arboleda, A. A. 2014. Estudio Piloto sobre la Ecología Alimentaria del Mono Araña de Cabeza Marrón (*Ateles fusciceps*) en el Chocó Ecuatoriano. Bachelor's thesis, Universidad San Francisco de Quito, Quito, Ecuador.
- Tirira, D. G. 2011. Libro Rojo de los Mamíferos del Ecuador. Publicación especial sobre los mamíferos del Ecuador 8. Fundación Mamíferos y Conservación, Pontificia Universidad Católica del Ecuador y Ministerio del Ambiente del Ecuador, Quito, Ecuador.
- Tirira, D. G. 2017. *Guía de Campo de Los Mamíferos del Ecuador*. Segunda Edición. Ediciones Murciélago Blanco. Publicación especial sobre los mamíferos del Ecuador, 11. Quito, Ecuador.
- van der Hoek, Y. 2017. The potential of protected areas to halt deforestation in Ecuador. *Environ. Conserv.* 44: 124–130.
- Viña, A., X. Chen, W. J. McConnell, W. Liu, W. Xu, Z. Ouyang, H. Zhang and J. Liu. 2011. Effects of natural disasters on conservation policies: the case of the 2008 Wenchuan Earthquake, China. *Ambio* 40: 274–284.
- WWF (World Wide Fund for Nature). 2015. Saving forests at risk. In: *Living Forests Report: Chapter 5.* 51pp. WWF. Gland, Switzerland. URL http://awsassets.panda.org/downloads/living_forests_report_chapter_5_1.pdf>.

Address of corresponding author:

Laura Cervera, Grupo de Estudio de Primates del Ecuador, Quito, Ecuador. E-mail: <laura.cervera24@gmail.com>.

Received for publication: 2 April 2018

Revised: 25 August 2018