### **ANTHROPOLOGY**

# More than 10,000 pre-Columbian earthworks are still hidden throughout Amazonia

Vinicius Peripato et al.

Indigenous societies are known to have occupied the Amazon basin for more than 12,000 years, but the scale of their influence on Amazonian forests remains uncertain. We report the discovery, using LIDAR (light detection and ranging) information from across the basin, of 24 previously undetected pre-Columbian earthworks beneath the forest canopy. Modeled distribution and abundance of large-scale archaeological sites across Amazonia suggest that between 10,272 and 23,648 sites remain to be discovered and that most will be found in the southwest. We also identified 53 domesticated tree species significantly associated with earthwork occurrence probability, likely suggesting past management practices. Closed-canopy forests across Amazonia are likely to contain thousands of undiscovered archaeological sites around which pre-Columbian societies actively modified forests, a discovery that opens opportunities for better understanding the magnitude of ancient human influence on Amazonia and its current state.

uring the pre-Columbian era, Amazonia was home to dense and complex societies throughout its vast forested area spanning 6.7 million km<sup>2</sup> (1). These ancient Indigenous societies had profound knowledge of earthmoving, riverine dynamics, soil enrichment, and plant and animal ecology, which allowed them to create domesticated landscapes that were more productive for humans (2-4). With earthmoving techniques, Indigenous peoples created a wide variety of earthworks (i.e., ring ditches, geoglyphs, ponds, and wells), mostly between 1500 and 500 years before present, with social, ceremonial, and defensive functions (5). Around these earthworks, they also managed hundreds of tree species, some of which show evidence of domestication (6-9), and effected long-lasting changes in forest composition (10-13). The scale and intensity of that landscape transformation remain unknown, in part because there has never been a comprehensive inventory of pre-Columbian sites across the basin.

Domesticated landscapes in Amazonia have mostly been discovered by means of evidence from on-the-ground surveys (5, 14). Earthworks can be detected by orbital optical satellites with very high spatial resolution (15), but that technique is mostly suitable for deforested areas (16). Airborne light detection and ranging (LIDAR) data—a remote sensing technique that can map microtopography beneath the forest canopy—has substantially changed our understanding of the magnitude of pre-Columbian urbanism in Mesoamerica (17, 18) and South America (19). Over the past decade, the use of LIDAR data has revealed the complexity of Mayan civilization by indicating a regionally inte-

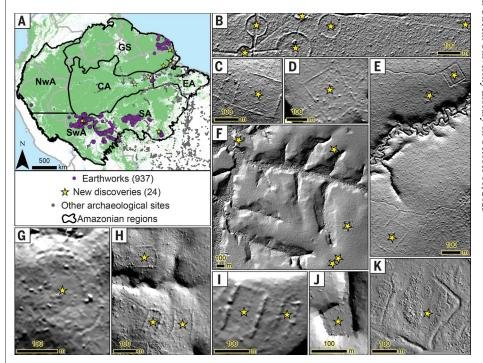
grated urban-rural community network in Mesoamerica (17). More recently, LIDAR enabled the detailed mapping of two monumental pre-Columbian settlements in an intensively domesticated landscape hidden under forest in southwestern Amazonia (19). Although Mesoamerican archaeological sites feature very different types of structures—stone construction as opposed to the use of earth, as in Amazonia—

LIDAR technology has substantially improur spatial understanding of archaeologsites in forested landscapes by enabling the visualization of ancient large-scale earthworks (18, 19) beneath the forest canopy. Because deforestation in Amazonia has removed about 17% of the natural vegetation cover to date (20), LIDAR has the potential to reveal many more discoveries in the remaining 83% of the basin that is opaque to other remote sensing approaches.

Here, we report a large number of previously undocumented pre-Columbian earthworks with geometrically patterned enclosures in an Amazon-wide LIDAR dataset covering 0.08% of the basin (21). We combine these newly discovered sites with a comprehensive dataset of existing archaeological sites (ring ditches, geoglyphs, ponds, and wells) to model areas likely to harbor as yet undetected earthworks hidden beneath remote forest landscapes. On the basis of our predictive model, we estimate the number of undocumented earthworks and identify domesticated tree species associated with earthwork presence.

# Archaeological discoveries beneath the canopy

Scanning 5315 km<sup>2</sup> of LIDAR data originally obtained for estimating aboveground biomass throughout the Amazonian forest (22) revealed



**Fig. 1.** Geographical distribution of known and newly discovered pre-Columbian geometric earthworks in Amazonia. (A) Map of previously reported and newly discovered earthworks (purple circles and yellow stars, respectively) reported in this study across six Amazonian regions: central Amazonia (CA), eastern Amazonia (EA), Guiana Shield (GS), northwestern Amazonia (NwA), southern Amazonia (SA), and southwestern Amazonia (SwA). (B) Newly discovered earthworks in SA. (C to F) Newly discovered earthworks in SwA. (G to I) Newly discovered earthworks in GS. (J and K) Newly discovered earthworks in CA. Scale bars, 100 m.

All authors and affiliations are listed at the end of this Research

24 unreported earthworks in southern, southwestern, central, and northern (the Guiana Shield) Amazonia (Fig. 1A) (21). We detected a fortified village in southern Amazonia (Fig. 1B), defensive and ceremonial sites in southwestern Amazonia (Fig. 1, C to F), crowned mountains and megalithic structures in the Guiana Shield (Fig. 1, G to I), and riverine sites on floodplains in central Amazonia (Fig. 1, J and K).

In southern Amazonia, we found an ancient plaza town located in the Upper Xingu Basin (Fig. 1B). This region is known to have supported dense populations in the past, distributed throughout plaza villages interconnected by road networks and surrounded by domesticated landscapes with a diverse array of terrestrial and aquatic resources (10, 23). It is also clear that the earthworks in this region extend beyond the sampled area of the 200-m-wide LIDAR transect, restraining their full identification. The layout of these earthworks is similar to that of other fortified villages documented in this region, which supports the idea that these structures were built before European contact (10, 15, 24).

In southwestern Amazonia, we found a combination of rectangular and circular features, known as geoglyphs, without detectable interconnecting roads occurring on flat terrain close to water bodies (Fig. 1, C to F). Documented defensive and ceremonial earthworks in this region were built around two millennia ago and are dispersed across the well-drained plateaus of the tributaries of the Purus and Madeira rivers (25).

In the Guiana Shield, we detected a combination of rectangular and circular features on plateaus near water bodies (Fig. 1, G to I). The region holds different types of earthworks with different usages: permanent settlements within crowned mountains in French Guiana (26) and ceremonial sites featuring megalithic structures arranged in circular clusters found along the coast of Amapá, Brazil (27).

In the floodplains of central Amazonia, a hotspot of pre-Columbian riverine settlements (3, 23, 28), we identified two other earthworks (Fig. 1, J and K). We considered these sites to be anthropogenic because of their straight edges, although the geometry of these sites is distinct from that of the earthworks found in upland forests. Constant sedimentary deposition over the centuries, through periodic floods, may have buried smaller features, preserving only the observed structures, which elsewhere have been associated with pre-Columbian fisheries management (29).

## Modeling basin-wide distribution of earthworks

By extrapolating the density of earthworks observed in our LIDAR data (0.0062 earthworks/km²) to the extent of Amazonia (6.7 million km²), we calculated that >41,000 earthworks may occur throughout the forest. However, given

that our LIDAR data covered only 0.08% of the total area of Amazonia and that earth-building societies were not evenly distributed across the basin (15, 30), more-rigorous methods were needed to estimate how many other as yet undocumented pre-Columbian earthworks might occur and where. To answer these questions, we used newly developed Bayesian statistical techniques and an inhomogeneous Poisson process (IPP) model (31), with an intensity function using intensity covariates and thinned by observability covariates (32). Recently, the use of other machine learning techniques such as random forests have become popular for species distribution models (SDMs). There is still

some uncertainty about this use (33), and the implementation of random forests to IPPs is still not available, but it might be a welcome addition to the toolkit of SDM analysis.

The aforementioned statistical analysis was based on the records of 937 known earthworks complemented by our discoveries (24 earthworks), with three bioclimatic, three edaphic, and three topographic variables as intensity covariates. More than 40 variables were considered in the model (table S1), and the selected ones (nine variables) cover gradients of temperature, precipitation, soil structure and fertility, topography, water-table depth, and distance to water bodies (21). Observability

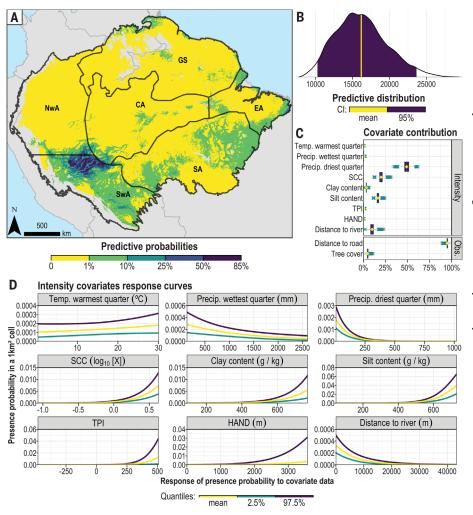
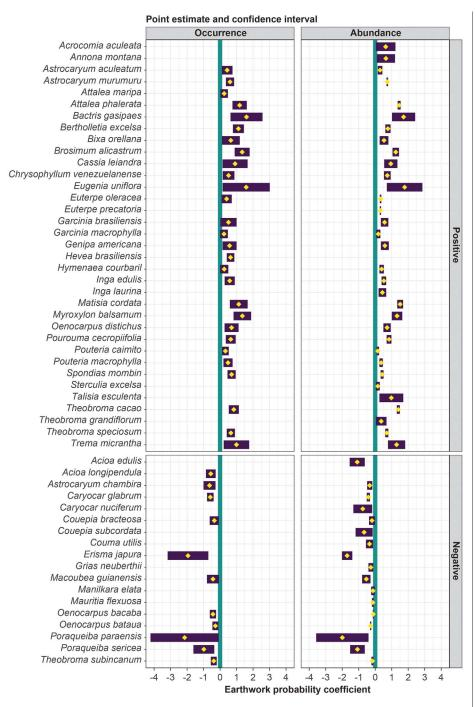


Fig. 2. Probability model of pre-Columbian earthworks across Amazonia. (A) Predicted probability of earthwork presence for 1-km² cells across six Amazonian regions using an inhomogeneous Poisson process predictive model: central Amazonia (CA), eastern Amazonia (EA), Guiana Shield (GS), northwestern Amazonia (NwA), southern Amazonia (SA), and southwestern Amazonia (SwA). Areas not modeled (NA) are greyed out. (B) Predictive probability function for the number of as yet undetected earthworks; the dark area under the curve represents the credibility interval (CI) of the probabilities associated with each number. (C) Boxplot of the estimated relative contribution of each covariate; the yellow diamond indicates the mean value. SCC, soil cation concentration; TPI, terrain position index; HAND, height above the nearest drainage. (D) Individual predicted probability of earthwork presence against intensity covariates. For projected areas across each Amazonian region on different probability thresholds, see table S2, and for the IPP model on continuous values, see fig. S1.



**Fig. 3. Significant relationships between the occurrence and abundance of domesticated tree species and the modeled distribution of earthworks in Amazonia.** Point estimates and confidence intervals of species significantly associated with predicted probability of earthwork presence, with an overall significance level of 5%. Positive species are more likely to occur and be abundant where predicted probability of earthwork presence is high, whereas negative species are less likely to occur and be abundant there.

covariates were used to describe the dataset sample preference by indicating the most favorable location for sample acquisition (32). The effect of sample selection bias was individually weighted for each sample (21).

Our model predicts the number of as yet undiscovered pre-Columbian structures at be-

tween 10,272 and 23,648, with 95% probability, giving an average of 16,187 sites (Fig. 2B). These estimates suggest that the earthworks already documented in the Amazon to date account for a mere 4 to 9% of the total, and that 91 to 96% of Amazonian earthworks remain undiscovered.

This predictive model indicated that earthworks are likely concentrated in southwestern Amazonia (Fig. 2A) and corroborated previous studies that found this region to be a hotspot of earth-building societies (13, 15, 34). In addition, nearly all the highest-probability cells (≥25% predicted probability) occur in a 94,713-km<sup>2</sup> rectangle that overlays a substantial portion of the Brazilian state of Acre. Indeed, southwestern Amazonia contains the earliest plant cultivation and domestication (9, 35), the oldest anthropogenic soils (35), low-density urbanism (19), and now a much higher density of earthworks. The underlying spatial data distribution may offer valuable information about pre-Columbian practices before European contact (36).

Our analysis also suggests that pre-Columbian societies engaged in earthwork construction in all other regions, covering a broader area than previously thought. However, earthworks are heterogeneously distributed across Amazonian regions. Almost 80% of the basin has a 0 to 1% predicted probability of earthwork presence for 1-km<sup>2</sup> cells. These low-probability areas are mostly located in northwestern, northern, and central Amazonia, whereas higherprobability areas (≥25% predicted probability, covering 1.41% of the basin) are located in southwestern Amazonia. Earth-building societies were very common in some parts of the basin, but they may not have occupied all of Amazonia (6, 15, 30, 37). Other types of domesticated landscapes, such as Amazonian dark earths, are widespread [see maps in (37-39)] in regions (e.g., central Amazonia) where the earthworks analyzed in our study (ring ditches, geoglyphs, ponds, and wells) are not commonly found. Given the diversity of pre-Columbian societies and their land-use practices over 12,000 years of ancient Amazonian history, forests were likely modified at varying intensities by different Indigenous populations through time (7, 38).

Forests modified by earth-building societies are more likely to occur in locations with high temperature and low precipitation during the wettest and driest quarters (Fig. 2, C and D). Areas with high soil content of clay and silt and high cation concentrations also show high probabilities of earthwork presence. In addition, earthworks tend to be located on plateaus with deep water tables, yet close to water bodies. This combination of environmental conditions probably facilitated the construction of earthworks by offering periods with less precipitation and higher temperature. and soils with a better texture for earthmoving. In addition, the presence of a drier season facilitates burning, which could help remove the vegetation for building earth structures (12), while higher soil cation concentrations could attract settlements for the development of diversified food production systems with plants managed and domesticated to different degrees (15, 30).

As expected, observability covariates indicate that previously reported earthworks are mostly found near roads, which facilitate field research (Fig. 2C). Tree cover, however, has no effect on the current distribution of earthworks. Thus, new earthworks can still be found even in deforested areas. The use of conventional very-high-resolution remote sensing data, guided by the probability surfaces produced here (Fig. 2A), is likely to reveal more previously undetected earthworks in both closed-canopy and deforested areas of Amazonia. In addition, the rise of machine learning techniques applied to archaeological site detection may lead to rapid discovery of new sites across deforested areas (40, 41).

In forested areas, LIDAR surveys guided by our discoveries (e.g., full coverage of the Fig. 1B site) and the probability surfaces in Fig. 2A are promising tools for discovering new sites. However, very-high-probability areas (≥50% predicted probability) cover 32,120 km², for which a complete LIDAR survey would require six times more data than have been collected to date in the Amazon. Thus, other approaches, such as mapping the distribution and abundance of domesticated species associated with earthwork presence, may help locate new sites within the Amazonian forest (42, 43).

# Relationships with domesticated species

We analyzed the relationship between the response (occurrence and abundance) of 79 domesticated tree species identified across 1676 forest plots (6) and the predicted probability of earthwork presence using generalized linear models to test whether forests with a higher probability of earthwork presence have a higher frequency and abundance of domesticated species (21). The occurrence and/or abundance of 35 domesticated species increased with the predicted probability of earthwork presence, while those of 18 species decreased. In total, the occurrence and/or abundance of 53 of the 79 domesticated species showed significant association with the predictive model of earthwork distribution (Fig. 3).

The species whose responses increased the most significantly along with the probability of earthwork occurrence are *Bertholletia excelsa* (P < 0.001,  $\beta = 1.13$ ), *Hevea brasiliensis* (P < 0.001,  $\beta = 0.65$ ), and *Brosimum alicastrum* (P < 0.001,  $\beta = 1.36$ ), on the basis of occurrence data, and *Astrocaryum murumuru* (P < 0.001,  $\beta = 0.71$ ), *Attalea phalerata* (P < 0.001,  $\beta = 1.42$ ), and *Theobroma cacao* (P < 0.001,  $\beta = 1.43$ ), on the basis of abundance data (fig. S2). The species whose responses decreased the most significantly are *Erisma japura* (P < 0.001,  $\beta = -1.94$ ), on the basis of occurrence data, and *E. japura* (P < 0.001,  $\beta = -1.7$ ) and *Oenocarpus bataua* (P < 0.001,  $\beta = -0.27$ ), on the basis of abundance data

(fig. S2). Although these highlighted species have multiple uses (44), they have mainly been used for their edible fruits and nuts in Amazonia, with the exception of *H. brasiliensis*, which has been used intensively for latex production (data S1). Species that are more frequent and abundant in forests with higher probability of earthwork occurrence were probably favored by a combination of interacting past Indigenous management practices and ecological processes (6). These results confirm previous archaeobotanical and ethnobotanical data that have already shown that some species (e.g., B. excelsa, Astrocaryum spp., and Attalea spp.) are more abundant on and near archaeological sites across Amazonia (8, 14, 36). Species that are less frequent and abundant in areas with a higher probability of earthwork occurrence likely prefer habitats where earthworks are usually not found, such as sandy soils with lower fertility (7), or were disfavored by past practices that might have had detrimental effects on some species (45).

# Social-ecological implications

The massive extent of archaeological sites and widespread human-modified forests across Amazonia is critically important for establishing an accurate understanding of interactions between human societies, Amazonian forests, and Earth's climate (37). Considering the widespread extent of locations modified by pre-Columbian management and cultivation practices, Amazonia can be viewed as an ancient social-ecological system, with long-term responses to climate change (46), more similar to old secondary forests than pristine climax ecosystems (10).

The discovery of earthworks hidden beneath dense forest canopies also indicates that, given sufficient time after these sites became depopulated, forests regenerated over the centuries. It is still unknown, however, the scale of structural and floristic differences between pristine and domesticated forests across Amazonia. The forest reclaimed the land, but this is not the case for the Indigenous societies that managed these forests and waterbodies and that created these large structures. These archaeological legacies can play a role in present-day debates around Indigenous territorial rights. They serve as tangible proof of an ancestor's occupation, way of life, and their relationship with the forest. Today, Indigenous peoples struggle to recognize their right to land originally inhabited by their ancestors, along with the protection of their territories, languages, cultures, and heritages. In addition to protecting the native peoples that remain, the institution of Indigenous lands also collaborates with forest conservation in times of debates on climate change and the search for solutions that minimize impacts on the climate and promote carbon neutrality.

These human-modified landscapes harbor an impressive archaeological heritage. Of the 24 earthworks newly reported in our study, 50% are located in areas with some degree of legal protection. When all 937 known earthworks are considered, however, only 9% are located inside Indigenous lands and protected areas. To date, most pre-Columbian earthworks have been discovered after deforestation. The highest density of known earthworks in Amazonia is, therefore, outside protected areas and mostly located in the region with the highest historical and current rates of deforestation, called the "Arc of Deforestation." Protected areas and Indigenous territories can act as barriers against illegal activities that promote the degradation and destruction of Amazonia's natural and cultural heritage, but their implementation and expansion depend on strong government policies and law enforcement (47, 48).

Ironically, modern-day deforestation is removing the very evidence of pre-Columbian land-use strategies that were able to transform the landscape without causing largescale deforestation (13). Today, Amazonia is experiencing expansion of agriculture and cattle ranching (49, 50), especially where earthworks are concentrated in the southern and southwestern regions, risking the destruction of earthworks and fracturing and hampering the identification of pre-Columbian occupation sites that provide direct evidence of ancient Indigenous territories. Our data on earthwork probability, suitable environmental conditions, and associated domesticated species should narrow the search for Indigenous heritage sites, enhanced by optical and LIDAR sensing to identify, monitor, and help conserve archaeological features. Amazonian forests clearly merit protection not only for their ecological and environmental value but also for their high archaeological, social, and biocultural value, which can teach modern society how to sustainably manage its natural resources.

#### REFERENCES AND NOTES

- E. G. Neves et al., "Chapter 8: Peoples of the Amazon before European colonization" in Amazon Assessment Report 2021 (UN Sustainable Development Solutions Network, 2021); https://doi.org/10.55161/LXIT5573.
- C. L. Erickson, in Time and Complexity in Historical Ecology: Studies in the Neotropical Lowlands, W. Balée, C. L. Erickson, Eds., Historical Ecology Series (Columbia Univ. Press, 2006), pp. 235–278.
- E. G. Neves, in The Handbook of South American Archaeology, H. Silverman, W. H. Isbell, Eds. (Springer, 2008), pp. 359–379.
- D. P. Schaan, Sacred Geographies of Ancient Amazonia: Historical Ecology of Social Complexity (Routledge, 2016).
- C. de P. Moraes, E. G. Neves, in *Encyclopedia of Global Archaeology*, C. Smith, Ed. (Springer International Publishing, Cham, 2020), pp. 3491–3503.
- 6. C. Levis et al., Science **355**, 925–931 (2017).
- 7. C. Levis et al., Front. Ecol. Evol. 5, 171 (2018).
- C. R. Clement, Econ. Bot. 53, 188–202 (1999).
- 9. U. Lombardo et al., Nature **581**, 190–193 (2020).
- 10. M. J. Heckenberger et al., Science 301, 1710-1714 (2003).
- M. J. Heckenberger, J. C. Russell, J. R. Toney, M. J. Schmidt, Philos. Trans. R. Soc. London Ser. B 362, 197–208 (2007).
- J. F. Carson et al., Proc. Natl. Acad. Sci. U.S.A. 111, 10497–10502 (2014).

- 13. J. Watling et al., Proc. Natl. Acad. Sci. U.S.A. 114, 1868–1873 (2017).
- 14. C. C. Mann. Science 321, 1148-1152 (2008).
- 15. J. G. de Souza et al., Nat. Commun. 9, 1125 (2018).
- 16. J. Iriarte et al., J. Comput. Appl. Archaeol. 3, 151-169 (2020).
- 17. M. A. Canuto et al., Science 361, eaau0137 (2018).
- A. F. Chase, D. Z. Chase, C. T. Fisher, S. J. Leisz, J. F. Weishampel, *Proc. Natl. Acad. Sci. U.S.A.* 109, 12916–12921 (2012).
- H. Prümers, C. J. Betancourt, J. Iriarte, M. Robinson, M. Schaich, Nature 606, 325–328 (2022).
- 20. C. M. Souza Jr. et al., Remote Sens. 12, 2735 (2020).
- 21. Materials and methods are available as supplementary materials.
- 22. G. Tejada, E. B. Görgens, F. D. B. Espírito-Santo, R. Z. Cantinho, J. P. Ometto. *Carbon Balance Manag.* **14**. 11 (2019).
- M. J. Heckenberger, J. B. Petersen, E. G. Neves, *Lat. Am. Antiq.* 10, 353–376 (1999).
- 24. M. J. Heckenberger et al., Science 321, 1214-1217 (2008).
- S. Saunaluoma, M. Pärssinen, D. Schaan, J. Field Archaeol. 43, 362–379 (2018).
- G. Odonne, J.-F. Molino, Les Nouv. l'archéologie 152, 11–15 (2018).
  M. P. Cabral, J. D. M. Saldanha, Rev. Arqueol. Pública 3, 7–13
- (2015).28. P. Stenborg, D. P. Schaan, C. G. Figueiredo, J. Field Archaeol.43, 44–57 (2018).
- 29. R. Blatrix et al., Sci. Rep. 8, 5998 (2018).
- C. H. McMichael, M. W. Palace, M. Golightly, J. Biogeogr. 41, 1733–1745 (2014).
- N. A. C. Cressie, in Statistics for Spatial Data, Wiley Series in Probability and Statistics (John Wiley & Sons, Inc., revised ed., 2015), pp. 575–723.
- G. A. Moreira, D. Gamerman, Ann. Appl. Stat. 16, 1848–1867 (2022).
- 33. R. Valavi, J. Elith, J. J. Lahoz-Monfort, G. Guillera-Arroita, *Ecography* 44, 1731–1742 (2021).
- 34. S. Y. Maezumi et al., Nat. Plants 4, 540-547 (2018).
- 35. J. Watling et al., PLOS ONE 13, e0199868 (2018).
- 36. P. Riris, J. Anthropol. Archaeol. 59, 101177 (2020).
- C. N. H. McMichael, F. Matthews-Bird, W. Farfan-Rios,
  K. J. Feeley, Proc. Natl. Acad. Sci. U.S.A. 114, 522–527 (2017).
- A. M. G. A. WinklerPrins, C. Levis, Ann. Am. Assoc. Geogr. 111, 858–868 (2021).
- 39. J. Iriarte et al., Quat. Sci. Rev. 248, 106582 (2020)
- H. A. Orengo et al., Proc. Natl. Acad. Sci. U.S.A. 117, 18240–18250 (2020).
- 41. A. Bonhage et al., Archaeol. Prospect. 28, 177-186 (2021).
- 42. M. P. Ferreira, M. Zortea, D. C. Zanotta, Y. E. Shimabukuro, C. R. de Souza Filho, *Remote Sens. Environ.* **179**, 66–78 (2016).
- 43. M. P. Ferreira et al., Ecol. Inform. 63, 101302 (2021).
- 44. S. D. Coelho et al., PLOS ONE 16, e0257875 (2021).
- 45. G. Odonne et al., Ecology 100, e02806 (2019).
- 46. R. J. W. Brienen et al., Nature **519**, 344–348 (2015).
- 47. K. V. Conceição et al., Land Use Policy 108, 105663 (2021).
- 48. G. de Oliveira et al., Forests 13, 16 (2021).
- 49. C. H. L. Silva Junior et al., Nat. Ecol. Evol. **5**, 144–145 (2021).
- 50. G. Mataveli, G. de Oliveira, Science 375, 275-276 (2022).
- V. Peripato et al., Data from: Over 10,000 Pre-Columbian earthworks are still hidden throughout Amazonia, version 1.0.0, Zenodo (2023); https://doi.org/10.5281/zenodo.7750985.

# ACKNOWLEDGMENTS

This paper is the result of the work of hundreds of different scientists and research institutions in the Amazon over the past 80 years. Without their hard work, this analysis would have been impossible. We thank members of the following projects and groups for providing data and support: Sustainable Landscapes Brazil project; Center for Science of the Terrestrial System; TRopical Ecosystems and Environmental Sciences; Amazon Tree Diversity Network: Amazonian Archaeological Sites Network: Pre-Columbian Amazon-Scale Transformations, Biodiversity Research Program in Western Amazon Center for Integrated Studies of Amazonian Biodiversity (PPBio-AmOc/INCT-CENBAM); and the Brazilian Space Agency (AEB). Funding: V.P. and C.L. were supported by the Coordination of Superior Level Staff Improvement under Academic Excellence Program (CAPES/PROEX) research grants (1681023, 88887.479608/2020, and 88887.474568/2020); C.L. was supported by National Council for Scientific and Technological Development (CNPQ) grants (159440/2018-1, and 400369/2021-4); D.Gam. was supported by a CNPQ grant (304742/2018-0); A.B.J. was supported by the European Research Council (ERC) under a Consolidator Grant (FP7-771056-LICCI); J.P.H. B.O. was supported by a São Paulo Research Foundation (FAPESP)

grant (2017/22269-2) and Airborne LASER Scanning data acquisition by the Amazon Fund grant (14.2.0929.1); H.L.G.C. was supported by a FAPESP grant (18/14423-4): H t S V H E G and R S were supported by a PVE-MEC/MCTI/CAPES/CNPq/FAPs grant (407232/2013-3); J.G.d.S., J.I., and M.Rob. were supported by Horizon 2020 grants (ERC Cog 616179 and ERC PoC\_777845); A.M.d.S. was supported by a CAPES grant (88887.607664/2021); D.S., J.-F.M., J.E., P.P., and J.C. were supported by an ANR grant (CEBA 10-LABX-25-01); H.L.d.Q. and J.L.L.M. were supported by MCT/CNPg/CT-INFRA/GEOMA grants (550373/2010-1 and 457515/2012-0); J.L.L.M. was supported by a CAPES/PDSE grant (88881.135761/2016-01) and a CAPES/Fapespa grant (1530801); E.M.V. was supported by a CNPq grant (308040/2017-1); B.M.F. was supported by a FAPESP grant (2016/25086-3); B.S.M., B.H.M.-J., and O.L.P. were supported by a CNPg/CAPES/FAPS/BC-Newton grant (441244/ 2016-5), a FAPEMAT grant (0589267/2016), and a Royal Society GCRF International Collaboration Award (ICA\R1\180100); T.W.H. was supported by an NSF/DEB grant (1556338); L.E.O.C.A. was supported by a CNPQ/PQ grant (314416/2020-0). Floristic identification in plots in the RAINFOR forest monitoring network and plot data management by ForestPlots.net have been supported by several Natural Environment Research Council grants to O.L.P. and colleagues (NE/B503384/1, NE/D01025X/1, NE/I02982X/1, NE/F005806/1, NE/D005590/1, NE/I028122/1, and NE/S011811/1) and the Gordon and Betty Moore Foundation. Author contributions: Conceptualization: V.P., C.L., and L.E.O.C.A. LIDAR raw data processing: V.P. Earthworks investigation: V.P., J.G.d.S., J.I., M.Rob., and L.E.O.A.C. Modeling: G.A.M. and D.Gam. Domestication investigation: V.P. and C.L. Writing - original draft: V.P., C.L., and L.E.O.A.C. Writing - review & editing: V.P., C.L., G.A.M., D.Gam., N.C.A.P., and L.E.O.A.C. All of the other authors contributed data, discussed further analyses, and commented on various versions of the manuscript, Competing interests: The authors declare that they have no competing interests. Data and materials availability: Data from publicly available sources are cited in the supplementary materials. Other data and computer codes used in the analysis are publicly available in Zenodo (51). License information: Copyright © 2023 the authors, some rights reserved; exclusive licensee American Association for the Advancement of Science. No claim to original US government works, https://www. science.org/about/science-licenses-journal-article-reuse

#### Authors:

Vinicius Peripato1\*+, Carolina Levis2+, Guido A. Moreira3, Dani Gamerman<sup>4</sup>, Hans ter Steege<sup>5</sup>, Nigel C. A. Pitman<sup>6</sup>, Jonas G. de Souza7, José Iriarte8, Mark Robinson8, André Braga Junqueira9, Thiago B. Trindade10, Fernando O. de Almeida11, Claide de Paula Moraes<sup>12</sup>, Umberto Lombardo<sup>13</sup>, Eduardo K. Tamanaha<sup>14</sup>, Shira Y. Maezumi<sup>15</sup>, Jean P. H. B. Ometto<sup>1</sup>, José R. G. Braga<sup>1</sup>, Wesley A. Campanharo<sup>1</sup>, Henrique L. G. Cassol<sup>1</sup>, Philipe R. Leal<sup>1</sup>, Mauro L. R. de Assis<sup>1</sup>, Adriana M. da Silva<sup>16</sup>, Oliver L. Phillips<sup>17</sup> Flávia R. C. Costa<sup>18</sup>, Bernardo Monteiro Flores<sup>2</sup>, Bruce Hoffman<sup>19</sup>, Terry W. Henkel<sup>20</sup>, Maria Natalia Umaña<sup>21</sup>, William E. Magnusson<sup>18</sup> Elvis H. Valderrama Sandoval<sup>22,23</sup>, Jos Barlow<sup>24</sup>, William Milliken<sup>25</sup>, Maria Aparecida Lopes<sup>26</sup>, Marcelo Fragomeni Simon<sup>27</sup> Tinde R. van Andel<sup>5,28</sup>, Susan G. W. Laurance<sup>29</sup>, William F. Laurance<sup>29</sup> Armando Torres-Lezama<sup>30</sup>, Rafael L. Assis<sup>31</sup>, Jean-François Molino<sup>32</sup>, Mickaël Mestre<sup>33</sup>, Michelle Hamblin<sup>34</sup>, Luiz de Souza Coelho<sup>35</sup>, Diogenes de Andrade Lima Filho<sup>35</sup>, Florian Wittmann<sup>36,3</sup> Rafael P. Salomão<sup>38,39</sup>, lêda Leão Amaral<sup>35</sup>, Juan Ernesto Guevara<sup>40,41</sup>, Francisca Dionízia de Almeida Matos<sup>35</sup>, Carolina V. Castilho<sup>42</sup>, Marcelo de Jesus Veiga Carim<sup>43</sup>, Dairon Cárdenas López<sup>44</sup>‡, Daniel Sabatier<sup>32</sup> Mariana Victória Irume<sup>35</sup>, Maria Pires Martins<sup>35</sup>, José Renan da Silva Guimarães<sup>45</sup>, Olaf S. Bánki<sup>5</sup>, Maria Teresa Fernandez Piedade<sup>37</sup>, José Ferreira Ramos<sup>35</sup>, Bruno Garcia Luize<sup>46</sup>, Evlyn Márcia Moraes de Leão Novo<sup>1</sup>, Percy Núñez Vargas<sup>47</sup>, Thiago Sanna Freire Silva<sup>48</sup>, Eduardo Martins Venticinque<sup>49</sup>, Angelo Gilberto Manzatto<sup>50</sup>, Neidiane Farias Costa Reis<sup>51</sup>, John Terborgh<sup>52,29</sup>, Katia Regina Casula<sup>51</sup>, Layon O. Demarchi<sup>37</sup>, Euridice N. Honorio Coronado<sup>53,5</sup> Abel Monteagudo Mendoza<sup>47,55</sup>, Juan Carlos Montero<sup>56,35</sup>, Jochen Schöngart<sup>37</sup>, Ted R. Feldpausch<sup>57,17</sup>, Adriano Costa Quaresma<sup>36,37</sup> Gerardo A. Aymard C. 58, Chris Baraloto 59, Nicolás Castaño Arboleda 44, Julien Engel<sup>32,59</sup>, Pascal Petronelli<sup>60</sup>, Charles Eugene Zartman<sup>35</sup> Timothy J. Killeen<sup>61</sup>, Beatriz S. Marimon<sup>62</sup>, Ben Hur Marimon-Junior<sup>62</sup>, Juliana Schietti<sup>35</sup>, Thaiane R. Sousa<sup>63</sup>, Rodolfo Vasquez<sup>50</sup> Lorena M. Rincón<sup>35</sup>, Erika Berenguer<sup>64,24</sup>, Joice Ferreira<sup>65</sup>. Bonifacio Mostacedo<sup>66</sup>, Dário Dantas do Amaral<sup>39</sup>, Hernán Castellanos<sup>67</sup> Marcelo Brilhante de Medeiros<sup>27</sup>, Ana Andrade<sup>68</sup>, José Luís Camargo<sup>68</sup> Emanuelle de Sousa Farias<sup>69,70</sup>, José Leonardo Lima Magalhães<sup>71,65</sup>, Henrique Eduardo Mendonça Nascimento<sup>35</sup>, Helder Lima de Queiroz<sup>72</sup>, Roel Brienen<sup>17</sup>, Juan David Cardenas Revilla<sup>35</sup>, Pablo R, Stevenson<sup>73</sup>,

Alejandro Araujo-Murakami<sup>74</sup>, Bruno Barçante Ladvocat Cintra<sup>75</sup>, Yuri Oliveira Feitosa<sup>76</sup>, Flávia Rodrigues Barbosa<sup>77</sup> Rainiellen de Sá Carpanedo<sup>77</sup>, Joost F. Duivenvoorden<sup>78</sup> Janaína da Costa de Noronha<sup>77</sup>, Domingos de Jesus Rodrigues<sup>77</sup> Janaina da Losta de Noronna", Dominigos de Jesus Kodrigues", Hugo F. Mogollón<sup>79</sup>, Leandro Valle Ferreira<sup>39</sup>, John Ethan Householder<sup>36</sup>, José Rafael Lozada<sup>80</sup>, James A. Comiskey<sup>81,22</sup>, Freddie C. Draper<sup>8382</sup>, José Julio de Toledo<sup>84</sup>, Gabriel Damasco<sup>85</sup>, Nállarett Dávila<sup>46</sup>§, Roosevelt García-Villacorta<sup>86,87</sup>, Aline Lopes<sup>86</sup>, Fernando Cornejo Valverde<sup>89</sup>, Alfonso Alonso<sup>82</sup>, Francisco Dallmeier<sup>82</sup>, Vitor H. F. Gomes<sup>90,9</sup> Eliana M. Jimenez<sup>92</sup>, David Neill<sup>93</sup>, Maria Cristina Peñuela Mora<sup>94</sup>, Daniel P. P. de Aguia<sup>9596</sup> Luzmila Arroyo<sup>74</sup>, Fernanda Antures Carvalho<sup>18,97</sup>, Fernanda Coelho de Souza<sup>18,17</sup>, Kenneth J. Feeley<sup>98,99</sup>, Rogerio Gribei<sup>35</sup>, Marcelo Petratti Pansonato<sup>35,100</sup>, Marcos Ríos Paredes<sup>101</sup>, Izaias Brasil da Silva<sup>102</sup>, Maria Julia Ferreira<sup>103</sup>, Paul V. A. Fine<sup>104</sup> Émile Fonty<sup>105,32</sup>, Marcelino Carneiro Guedes<sup>106</sup>, Juan Carlos Licona<sup>56</sup> Toby Pennington<sup>57,107</sup>, Carlos A. Peres<sup>108</sup>, Boris Eduardo Villa Zegarra<sup>109</sup>, Germaine Alexander Parada<sup>74</sup>, Guido Pardo Molina<sup>110</sup>, Vincent Antoine Vos<sup>110</sup>, Carlos Cerón<sup>111</sup>, Paul Maas<sup>5</sup> Marcos Silveira<sup>112</sup>, Juliana Stropp<sup>113</sup>, Raquel Thomas<sup>114</sup>, Tim R. Baker<sup>17</sup>, Doug Daly<sup>115</sup>, Isau Huamantupa-Chuquimaco<sup>116</sup>, Ima Célia Guimarães Vieira<sup>39</sup>, Bianca Weiss Albuguerque<sup>3</sup> Alfredo Fuentes<sup>117,118</sup>, Bente Klitgaard<sup>119</sup>, José Luis Marcelo-Peña<sup>120</sup>, Miles R. Silman<sup>121</sup>, J. Sebastián Tello<sup>118</sup>, Corine Vriesendorp<sup>6</sup>, Jerome Chave<sup>122</sup>, Anthony Di Fiore<sup>123,124</sup>, Renato Richard Hilário<sup>84</sup> Juan Fernando Phillips<sup>125</sup>, Gonzalo Rivas-Torres<sup>124,126</sup>, Patricio von Hildebrand<sup>127</sup>, Luciana de Oliveira Pereira<sup>57</sup> Edelcilio Marques Barbosa<sup>35</sup>, Luiz Carlos de Matos Bonates<sup>35</sup>, Hilda Paulette Dávila Doza<sup>101</sup>, Ricardo Zárate Gómez<sup>12</sup> George Pepe Gallardo Gonzales<sup>101</sup>, Therany Gonzales<sup>129</sup>, Yadvinder Malhi<sup>130</sup>, Ires Paula de Andrade Miranda<sup>35</sup>, Linder Felipe Mozombite Pinto<sup>101</sup>, Adriana Prieto<sup>131</sup>, Agustín Rudas<sup>131</sup>, Ademir R. Ruschel<sup>65</sup>, Natalino Silva<sup>132</sup>, César I. A. Vela<sup>133</sup>, Egleé L. Zent<sup>134</sup>, Stanford Zent<sup>134</sup>, Angela Cano<sup>73,135</sup>, Yrma Andreina Carrero Márquez<sup>136</sup>, Diego F. Correa<sup>73,137</sup>, Janaina Barbosa Pedrosa Costa<sup>106</sup>, David Galbraith<sup>17</sup>, Milena Holmgren<sup>138</sup>, Michelle Kalamandeen<sup>139</sup> Guilherme Lobo<sup>37</sup>, Marcelo Trindade Nascimento<sup>140</sup> Alexandre A. Oliveira 100, Hirma Ramirez-Angulo 30, Maira Rocha 37 Veridiana Vizoni Scudeller<sup>141</sup>, Rodrigo Sierra<sup>142</sup>, Milton Tirado<sup>142</sup>, Geertie van der Heijden<sup>143</sup>. Emilio Vilanova Torre<sup>30,14</sup> Manuel Augusto Ahuite Reategui<sup>145</sup>, Cláudia Baider<sup>146,100</sup> Manuer Augusto Anute reategui , ciaudia baider Henrik Balslev<sup>147</sup>, Sasha Cárdenas<sup>7,3</sup>, Luisa Fernanda Casas<sup>7,3</sup>, William Farfan-Rios<sup>47,118,148</sup>, Cid Ferreira<sup>35</sup>, Reynaldo Linares-Palomino<sup>82</sup>, Casimiro Mendoza<sup>149,150</sup>, Italo Mesones<sup>10,4</sup>, Ligia Estela Urrego Giraldo<sup>151</sup>, Daniel Villarroel<sup>74,152</sup>, Roderick Zagt<sup>153</sup>, Miguel N. Alexiades<sup>154</sup> Edmar Almeida de Oliveira<sup>62</sup>, Karina Garcia-Cabrera<sup>121</sup>, Lionel Hernandez<sup>67</sup>, Walter Palacios Cuenca<sup>155</sup>, Susamar Pansini<sup>51</sup>, Daniela Pauletto<sup>156</sup>, Fredy Ramirez Arevalo<sup>23</sup>, Adeilza Felipe Sampaio<sup>51</sup> Luis Valenzuela Gamarra<sup>55</sup>, Luiz E. O. C. Aragão<sup>1,57</sup>\*

<sup>1</sup>Division of Earth Observation and Geoinformatics, General Coordination of Earth Sciences, National Institute for Space Research (INPE). São José dos Campos, SP, Brazil. <sup>2</sup>Postgraduate Program in Ecology, Federal University of Santa Catarina (UFSC), Florianópolis, SC, Brazil. <sup>3</sup>Centre of Molecular and Environmental Biology, Universidade do Minho, Braga, Portugal. <sup>4</sup>Departamento de Métodos Estatísticos, Universidade Federal do Rio de Janeiro (UFRJ), Rio de Janeiro, RJ, Brazil. 5Naturalis Biodiversity Center, Leiden, Netherlands. 6Quantitative Biodiversity Dynamics, Utrecht University, Utrecht, Netherlands. <sup>7</sup>Science and Education, The Field Museum, Chicago, IL, USA. <sup>8</sup>Department of Humanities, Universitat Pompeu Fabra, Barcelona, Spain. <sup>9</sup>Department of Archaeology, College of Humanities, University of Exeter, Exeter, UK. 10 Institut de Ciència i Tecnologia Ambientals, Universitat Autònoma de Barcelona, Barcelona, Spain, 11 Instituto do Património Histórico e Artístico Nacional (IPHAN), Centro Nacional de Arqueologia (CNA), Brasília, DF, Brazil. 12 Departamento de Arqueologia, Universidade Federal de Sergipe (UFS), Laranjeiras, SE, Brazil. <sup>13</sup>Programa de Antropologia e Arqueologia, Universidade Federal do Oeste do Pará (UFOPA), Santarém, PA, Brazil. 14Geographisches Institut, University of Bern, Bern, Switzerland. 15 Instituto de Desenvolvimento Sustentável Mamirauá, Tefé, AM, Brazil. 16 Department of Archaeology, Max Planck Institute of Geoanthropology, Jena, Germany. 17 Postgraduate Program in Geography, Institute of Geography, Federal University of Uberlândia (UFU), Uberlândia, MG, Brazil. <sup>18</sup>School of Geography, University of Leeds, Leeds, UK. <sup>19</sup>Coordenação de Pesquisas em Ecologia, Instituto Nacional de Pesquisas da Amazônia (INPA), Manaus, AM, Brazil. 20 Amazon Conservation Team. Arlington, VA, USA. <sup>21</sup>Department of Biological Sciences, Humboldt State University, Arcata, CA, USA. <sup>22</sup>Department of Ecology and Evolutionary Biology, University of Michigan, Ann Arbor, MI, USA. <sup>23</sup>Department of Biology, University of Missouri, St. Louis, MO, USA. <sup>24</sup>Facultad de Biologia, Universidad Nacional de la Amazonia Peruana, Iguitos, Loreto, Peru, 25 Lancaster Environment Centre, Lancaster

University, Lancaster, Lancashire, UK. <sup>26</sup>Department for Ecosystem Stewardship, Royal Botanic Gardens, Richmond, Surrey, UK. <sup>27</sup>Instituto de Ciências Biológicas, Universidade Federal do Pará (UFPA), Belém, PA, Brazil. <sup>28</sup>Embrapa Recursos Genéticos e Biotecnologia, Parque Estação Biológica, Prédio da Botânica e Ecologia, Brasilia, DF, Brazil. <sup>29</sup>Biosystematics Group, Wageningen University, Wageningen, Netherlands. 30 Centre for Tropical Environmental and Sustainability Science and College of Science and Engineering, James Cook University, Cairns, OLD, Australia. 31 Instituto de Investigaciones para el Desarrollo Forestal (INDEFOR), Universidad de los Andes, Conjunto Forestal, Mérida, Mérida, Venezuela. 32 Biodiversity and Ecosystem Services, Instituto Tecnológico Vale, Belém, PA, Brazil. 33 AMAP, IRD, Cirad, CNRS, INRAE, Université de Montpellier, Montpellier, France. <sup>34</sup>Institut National de Recherches Archéologiques Préventives, Bègles, France. 35 Direction des Affaires Culturelles (DAC Guyane), Cayenne, French Guiana, 36Coordenação de Biodiversidade, Instituto Nacional de Pesquisas da Amazônia (INPA), Manaus, AM, Brazil. <sup>37</sup>Wetland Department, Institute of Geography and Geoecology, Karlsruhe Institute of Technology (KIT), Rastatt, Germany. 38 Ecology, Monitoring and Sustainable Use of Wetlands (MAUA), Instituto Nacional de Pesquisas da Amazônia (INPA), Manaus, AM, Brazil. 39 Programa de Pós-Graduação em Ciências Biológicas e Botânica Tropical, Universidade Federal Rural da Amazônia (UFRA), Belém, PA, Brazil. <sup>40</sup>Coordenação de Botânica, Museu Paraense Emílio Goeldi, Belém, PA, Brazil. <sup>41</sup>Grupo de Investigación en Biodiversidad, Medio Ambiente y Salud (BIOMAS), Universidad de las Américas, Campus Queri, Quito, Ecuador. 42 Centro de Pesquisa Agroflorestal de Roraima, Embrapa Roraima, Boa Vista, RR, Brazil. <sup>43</sup>Departamento de Botânica, Instituto de Pesquisas Científicas e Tecnológicas do Amapá (IEPA), Macapá, AP, Brazil. 44Herbario Amazónico Colombiano, Instituto Amazónico de Investigaciones Científicas (SINCHI), Bogotá, DC, Colombia. <sup>45</sup>Amcel Amapá Florestal e Celulose S.A, Santana, AP, Brazil. <sup>46</sup>Departamento de Biologia Vegetal, Instituto de Biologia, Universidade Estadual de Campinas (UNICAMP), Campinas, SP, Brazil. <sup>47</sup>Herbario Vargas, Universidad Nacional de San Antonio Abad del Cusco (UNSAAC), Cusco, Cusco, Peru. <sup>48</sup>Biological and Environmental Sciences, University of Stirling, Stirling, UK. 49 Departamento de Ecologia, Centro de Biociências, Universidade Federal do Rio Grande do Norte (UFRN), Natal, RN, Brazil. 50 Departamento de Biologia, Universidade Federal de Rondônia (UNIR), Porto Velho, RO, Brazil, <sup>51</sup>Programa de Pós-Graduação em Biodiversidade e Biotecnologia, Universidade Federal de Rondônia (UNIR), Porto Velho, RO, Brazil. 52Department of Biology and Florida Museum of Natural History, University of Florida, Gainesville, FL, USA. 53 Instituto de Investigaciones de la Amazonía Peruana (IIAP), Iguitos, Loreto, Peru. <sup>54</sup>School of Geography and Sustainable Development, University of St Andrews, St Andrews, UK. <sup>55</sup>Jardín Botánico de Missouri, Oxapampa, Pasco, Peru. <sup>56</sup>Instituto Boliviano de Investigacion Forestal, Santa Cruz, Santa Cruz, Bolivia. <sup>57</sup>Geography, College of Life and Environmental Sciences, University of Exeter, Exeter, UK. <sup>58</sup>Programa de Ciencias del Agro y el Mar, Herbario Universitario (PORT), UNELLEZ-Guanare, Guanare, Portuguesa, Venezuela, <sup>59</sup>International Center for Tropical Botany (ICTB), Department of Biological Sciences, Florida International University, Miami, FL, USA. 60 Paracou research station, UMR EcoFoG Université de Guyane, Campus agronomique, Kourou Cedex, French Guiana. <sup>61</sup>Agteca-Amazonica, Santa Cruz, Bolivia. <sup>62</sup>Programa de Pós-Graduação em Ecologia e Conservação. Universidade do Estado de Mato Grosso (UNEMAT), Nova Xavantina, MT, Brazil, 63Programa de Pós-Graduação em Ecologia, Instituto Nacional de Pesquisas da Amazônia (INPA), Manaus, AM, Brazil. 64Environmental Change Institute, University of Oxford, Oxford, Oxfordshire, UK. <sup>65</sup>Empresa Brasileira de Pesquisa Agropecuária, Embrapa Amazônia Oriental, Belém, PA, Brazil. 66Facultad de Ciencias Agrícolas, Universidad Autónoma Gabriel René Moreno, Santa Cruz, Santa Cruz, Bolivia, <sup>67</sup>Centro de Investigaciones Ecológicas de Guayana, Universidad Nacional Experimental de Guayana, Puerto Ordaz, Bolivar, Venezuela. <sup>68</sup>Projeto Dinâmica Biológica de Fragmentos Florestais, Instituto Nacional de Pesquisas da Amazônia (INPA), Manaus, AM, Brazil. <sup>69</sup>Laboratório de Ecologia de Doenças Transmissíveis da Amazônia (EDTA), Instituto Leônidas e Maria Deane (Fiocruz Amazônia). Manaus, AM, Brazil. <sup>70</sup>Programa de Pós-graduação em Biodiversidade e Saúde, Instituto Oswaldo Cruz (Fiocruz), Rio de Janeiro, RJ, Brazil.

<sup>71</sup>Programa de Pós-Graduação em Ecologia, Universidade Federal do Pará (UFPA), Belém, PA, Brazil. 72 Diretoria Técnico-Científica, Instituto de Desenvolvimento Sustentável Mamirauá, Tefé, AM, Brazil. <sup>73</sup>Laboratorio de Ecología de Bosques Tropicales y Primatología, Universidad de los Andes, Bogotá, DC, Colombia. <sup>74</sup>Museo de Historia Natural Noel Kempff Mercado, Universidad Autónoma Gabriel Rene Moreno, Santa Cruz, Santa Cruz, Bolivia. 75 Departamento de Botânica, Instituto de Biociências, Universidade de São Paulo (USP), São Paulo, SP. Brazil. <sup>76</sup>Programa de Pós-Graduação em Botânica, Instituto Nacional de Pesquisas da Amazônia (INPA), Manaus, AM, Brazil. <sup>77</sup>Institute of Natural, Human, and Social Sciences (ICNHS), Federal University of Mato Grosso (UFMT), Sinop, MT, Brazil. 78Institute of Biodiversity and Ecosystem Dynamics, University of Amsterdam, Amsterdam, Netherlands. 79Endangered Species Coalition, Silver Spring, MD, USA. 80 Facultad de Ciencias Forestales y Ambientales, Instituto de Investigaciones para el Desarrollo Forestal. Universidad de los Andes, Mérida, Mérida, Venezuela. <sup>81</sup>Inventory and Monitoring Program, National Park Service, Fredericksburg, VA, USA. 82Center for Conservation and Sustainability, Smithsonian Conservation Biology Institute, Washington, DC, USA. 83Department of Geography and Planning, University of Liverpool, Liverpool, UK. 84Departamento de Meio Ambiente e Desenvolvimento, Universidade Federal do Amapá (UNIFAP), Macapá, AP, Brazil. 85Gothenburg Global Biodiversity Centre, University of Gothenburg, Gothenburg, Sweden. 86Programa Restauración de Ecosistemas (PRE), Centro de Innovación Científica Amazónica (CINCIA), Tambopata, Madre de Dios, Peru. 87Peruvian Center for Biodiversity and Conservation (PCBC), Iquitos, Loreto, Peru. <sup>88</sup>Department of Ecology, Institute of Biological Sciences, University of Brasilia (UNB), Brasilia, DF, Brazil. <sup>89</sup>Andes to Amazon Biodiversity Program, Madre de Dios, Madre de Dios, Peru. 90 Escola de Negócios Tecnologia e Inovação, Centro Universitário do Pará, Belém, PA, Brazil. 91 Environmental Science Program, Geosciences Department, Universidade Federal do Pará (UFPA), Belém, PA, Brazil, <sup>92</sup>Grupo de Ecología y Conservación de Fauna y Flora Silvestre, Instituto Amazónico de Investigaciones Imani, Universidad Nacional de Colombia sede Amazonia, Leticia, Amazonas, Colombia. 93 Universidad Estatal Amazónica, Puyo, Pastaza, Ecuador. 94Universidad Regional Amazónica IKIAM, Tena, Napo, Ecuador. 95Procuradoria-Geral de Justiça, Ministério Público do Estado do Amazonas, Manaus, AM, Brazil. 96Coordenação de Dinâmica Ambiental, Instituto Nacional de Pesquisas da Amazônia (INPA), Manaus, AM, Brazil. 97 Departamento de Genética, Instituto de Ciências Biológicas, Ecologia e Evolução, Universidade Federal de Minas Gerais (UFMG), Belo Horizonte, MG, Brazil. 98 Department of Biology, University of Miami, Coral Gables, FL, USA. 99 Fairchild Tropical Botanic Garden, Coral Gables, FL, USA. 100 Departamento de Ecologia, Instituto de Biociências, Universidade de São Paulo (USP), São Paulo, SP, Brazil. 101 Servicios de Biodiversidad EIRL, Iquitos, Loreto, Peru. <sup>102</sup>Postgraduate Program in Biodiversity and Biotechnology Bionorte, Federal University of Acre (UFAC), Rio Branco, AC, Brazil. 103 Postgraduate Program in Ethnobiology and Nature Conservation, Federal Rural University of Pernambuco (UFRPE), Pernambuco, PB, Brazil. 104Department of Integrative Biology, University of California, Berkeley, CA, USA. <sup>105</sup>Direction régionale de la Guyane, Office national des forêts, Cayenne, French Guiana. 106 Empresa Brasileira de Pesquisa Agropecuária, Embrapa Amapá, Macapá, AP, Brazil. 107 Tropical Diversity Section, Royal Botanic Garden Edinburgh, Edinburgh, Scotland, UK. 108 School of Environmental Sciences, University of East Anglia, Norwich, UK. <sup>109</sup>Direccíon de Evaluación Forestal y de Fauna Silvestre, Magdalena del Mar, Lima, Peru. <sup>110</sup>Instituto de Investigaciones Forestales de la Amazonía, Universidad Autónoma del Beni José Ballivián, Campus Universitario Final, Riberalta, Beni, Bolivia. <sup>111</sup>Escuela de Biología Herbario Alfredo Paredes, Universidad Central, Quito, Pichincha, Ecuador. 112 Centro de Ciências Biológicas e da Natureza, Universidade Federal do Acre (UFAC), Rio Branco, AC, Brazil. 113 Museo Nacional de Ciencias Naturales (MNCN-CSIC), Madrid, Spain.  $^{114}$ Iwokrama International Centre for Rain Forest Conservation and Development, Georgetown, Guyana. 115New York Botanical Garden, Bronx, New York, NY, USA. 116 Herbario HAG, Universidad Nacional Amazónica de Madre de Dios (UNAMAD), Puerto Maldonado, Madre de Dios, Peru. 117Herbario Nacional de Bolivia, Universitario UMSA, La Paz, La Paz, Bolivia. <sup>118</sup>Center for Conservation and Sustainable Development, Missouri Botanical Garden, St. Louis,

MO, USA. 119 Department for Accelerated Taxonomy, Royal Botanic Gardens, Richmond, Surrey, UK. 120 Departamento Académico de Ingenieria Forestal y Ambiental, Universidad Nacional de Jaén, Jaén, Cajamarca, Peru. <sup>121</sup>Biology Department and Center for Energy, Environment and Sustainability, Wake Forest University, Winston Salem, NC, USA. 122 Laboratoire Evolution et Diversité Biologique, Université Paul Sabatier CNRS UMR 5174 EDB, Toulouse, France. <sup>123</sup>Department of Anthropology, University of Texas at Austin, Austin, TX, USA. 124 Estación de Biodiversidad Tiputini, Colegio de Ciencias Biológicas y Ambientales, Universidad San Francisco de Quito-USFQ, Quito, Pichincha, Ecuador. 125 Fundación Puerto Rastrojo, Bogotá, DC, Colombia. 126 Department of Wildlife Ecology and Conservation, University of Florida, Gainesville, FL, USA. 127 Fundación Estación de Biología, Bogotá, DC, Colombia. 128 PROTERRA, Instituto de Investigaciones de la Amazonía Peruana (IIAP), Iguitos, Loreto, Peru. <sup>129</sup>ACEER Foundation, Puerto Maldonado, Madre de Dios, Peru. <sup>130</sup>Environmental Change Institute, Oxford University Centre for the Environment, Oxford, England, UK. 131 Instituto de Ciencias Naturales, Universidad Nacional de Colombia, Bogotá, DC, Colombia. 132 Instituto de Ciência Agrárias, Universidade Federal Rural da Amazônia (UFRA), Belém, PA, Brazil. 133 Escuela Profesional de Ingeniería Forestal, Universidad Nacional de San Antonio Abad del Cusco, Puerto Maldonado, Madre de Dios, Peru. <sup>134</sup>Laboratory of Human Ecology, Instituto Venezolano de Investigaciones Científicas (IVIC), Caracas, DC, Venezuela. 135 Cambridge University Botanic Garden, Cambridge University, Cambridge, UK. 136Programa de Maestria de Manejo de Bosques, Universidad de los Andes, Mérida, Mérida, Venezuela. <sup>7</sup>Centre for Biodiversity and Conservation Science (CBCS), The University of Queensland, Brisbane, QLD, Australia. <sup>138</sup>Resource Ecology Group, Wageningen University & Research, Wageningen, Gelderland, Netherlands. <sup>139</sup>School of Earth, Environment and Society, McMaster University, Hamilton, Ontario, Canada. 140 Laboratório de Ciências Ambientais. Universidade Estadual do Norte Fluminense (UENF), Campos dos Goytacazes, RJ, Brazil. 141 Departamento de Biologia, Instituto de Ciências Biológicas (ICB), Universidade Federal do Amazonas (UFAM), Manaus, AM, Brazil. 142 GeolS, Quito, Pichincha, Ecuador. <sup>143</sup>Faculty of Social Sciences, University of Nottingham, University Park, Nottingham, UK. <sup>144</sup>Wildlife Conservation Society (WCS), New York, NY, USA. 145 Medio Ambiente, PLUSPRETOL, Iguitos, Loreto, Peru, 146The Mauritius Herbarium, Agricultural Services, Ministry of Agro-Industry and Food Security, Reduit, Mauritius. 147 Department of Biology, Aarhus University, Aarhus C, Aarhus, Denmark. 148 Living Earth Collaborative, Washington University in St. Louis, St. Louis, MO, USA. 149 Escuela de Ciencias Forestales (ESFOR), Universidad Mayor de San Simon (UMSS), Sacta, Cochabamba, Bolivia, 150FOMABO, Maneio Forestal en las Tierras Tropicales de Bolivia, Sacta, Cochabamba, Bolivia. 151 Departamento de Ciencias Forestales, Universidad Nacional de Colombia, Medellín, Antioquia, Colombia. 152 Fundación Amigos de la Naturaleza (FAN), Santa Cruz, Santa Cruz, Bolivia. 153 Tropenbos International, Ede, Netherlands. 154School of Anthropology and Conservation, University of Kent, Canterbury, Kent, UK. 155Herbario Nacional del Ecuador, Universidad Técnica del Norte, Quito, Pichincha, Ecuador. 156 Instituto de Biodiversidade e Florestas, Universidade Federal do Oeste do Pará (FOPROP), Campus Tapajós, Santarém, PA, Brazil.

# \*Corresponding author. Email: vinicius.peripato@gmail.com (V.P.); luiz.aragao@inpe.br (L.E.O.C.A.)

†These authors contributed equally to this work. ‡Deceased. §Deceased.

### SUPPLEMENTARY MATERIALS

science.org/doi/10.1126/science.ade2541 Materials and Methods Figs. S1 to S19 Tables S1 to S5 References (52–80) MDAR Reproducibility Checklist Data S1 and S2

Submitted 16 September 2022; accepted 31 August 2023 10.1126/science.ade2541



# More than 10,000 pre-Columbian earthworks are still hidden throughout Amazonia

Vinicius Peripato, Carolina Levis, Guido A. Moreira, Dani Gamerman, Hans ter Steege, Nigel C. A. Pitman, Jonas G. de Souza, José Iriarte, Mark Robinson, André Braga Junqueira, Thiago B. Trindade, Fernando O. de Almeida, Claide de Paula Moraes, Umberto Lombardo, Eduardo K. Tamanaha, Shira Y. Maezumi, Jean P. H. B. Ometto, José R. G. Braga, Wesley A. Campanharo, Henrique L. G. Cassol, Philipe R. Leal, Mauro L. R. de Assis, Adriana M. da Silva, Oliver L. Phillips, Flávia R. C. Costa, Bernardo Monteiro Flores, Bruce Hoffman, Terry W. Henkel, Maria Natalia Umaña, William E. Magnusson, Elvis H. Valderrama Sandoval, Jos Barlow, William Milliken, Maria Aparecida Lopes, Marcelo Fragomeni Simon, Tinde R. van Andel, Susan G. W. Laurance, William F. Laurance, Armando Torres-Lezama, Rafael L. Assis, Jean-François Molino, Mickaël Mestre, Michelle Hamblin, Luiz de Souza Coelho, Diogenes de Andrade Lima Filho, Florian Wittmann, Rafael P. Salomão, Iêda Leão Amaral, Juan Ernesto Guevara, Francisca Dionízia de Almeida Matos, Carolina V. Castilho, Marcelo de Jesus Veiga Carim, Dairon Cárdenas López, Daniel Sabatier, Mariana Victória Irume, Maria Pires Martins, José Renan da Silva Guimarães, Olaf S. Bánki, Maria Teresa Fernandez Piedade, José Ferreira Ramos, Bruno Garcia Luize, Evlyn Márcia Moraes de Leão Novo, Percy Núñez Vargas, Thiago Sanna Freire Silva, Eduardo Martins Venticinque, Angelo Gilberto Manzatto, Neidiane Farias Costa Reis, John Terborgh, Katia Regina Casula, Layon O. Demarchi, Euridice N. Honorio Coronado, Abel Monteagudo Mendoza, Juan Carlos Montero, Jochen Schöngart, Ted R. Feldpausch, Adriano Costa Quaresma, Gerardo A. Aymard C., Chris Baraloto, Nicolás Castaño Arboleda, Julien Engel, Pascal Petronelli, Charles Eugene Zartman, Timothy J. Killeen, Beatriz S. Marimon, Ben Hur Marimon-Junior, Juliana Schietti, Thaiane R. Sousa, Rodolfo Vasquez, Lorena M. Rincón, Erika Berenguer, Joice Ferreira, Bonifacio Mostacedo, Dário Dantas do Amaral, Hernán Castellanos, Marcelo Brilhante de Medeiros, Ana Andrade, José Luís Camargo, Emanuelle de Sousa Farias, José Leonardo Lima Magalhães, Henrique Eduardo Mendonça Nascimento, Helder Lima de Queiroz, Roel Brienen, Juan David Cardenas Revilla, Pablo R. Stevenson, Alejandro Araujo-Murakami, Bruno Barçante Ladvocat Cintra, Yuri Oliveira Feitosa, Flávia Rodrigues Barbosa, Rainiellen de Sá Carpanedo, Joost F. Duivenvoorden, Janaína da Costa de Noronha, Domingos de Jesus Rodrigues, Hugo F. Mogollón, Leandro Valle Ferreira, John Ethan Householder, José Rafael Lozada, James A. Comiskey, Freddie C. Draper, José Julio de Toledo, Gabriel Damasco, Nállarett Dávila, Roosevelt García-Villacorta, Aline Lopes, Fernando Cornejo Valverde, Alfonso Alonso, Francisco Dallmeier, Vitor H. F. Gomes, Eliana M. Jimenez, David Neill, Maria Cristina Peñuela Mora, Daniel P. P. de Aguiar, Luzmila Arroyo, Fernanda Antunes Carvalho, Fernanda Coelho de Souza, Kenneth J. Feeley, Rogerio Gribel, Marcelo Petratti Pansonato, Marcos Ríos Paredes, Izaias Brasil da Silva, Maria Julia Ferreira, Paul V. A. Fine, Émile Fonty, Marcelino Carneiro Guedes, Juan Carlos Licona, Toby Pennington, Carlos A. Peres, Boris Eduardo Villa Zegarra, Germaine Alexander Parada, Guido Pardo Molina, Vincent Antoine Vos, Carlos Cerón, Paul Maas, Marcos Silveira, Juliana Stropp, Raquel Thomas, Tim R. Baker, Doug Daly, Isau Huamantupa-Chuquimaco, Ima Célia Guimarães Vieira, Bianca Weiss Albuquerque, Alfredo Fuentes, Bente Klitgaard, José Luis Marcelo-Peña, Miles R. Silman, J. Sebastián Tello, Corine Vriesendorp, Jerome Chave, Anthony Di Fiore, Renato Richard Hilário, Juan Fernando Phillips, Gonzalo Rivas-Torres, Patricio von Hildebrand, Luciana de Oliveira Pereira, Edelcilio Marques Barbosa, Luiz Carlos de Matos Bonates, Hilda Paulette Dávila Doza, Ricardo Zárate Gómez, George Pepe Gallardo Gonzales, Therany Gonzales, Yadvinder Malhi, Ires Paula de Andrade Miranda, Linder Felipe Mozombite Pinto, Adriana Prieto, Agustín Rudas, Ademir R. Ruschel, Natalino Silva, César I. A. Vela, Egleé L. Zent, Stanford Zent, Angela Cano, Yrma Andreina Carrero Márquez, Diego F. Correa, Janaina Barbosa Pedrosa Costa, David Galbraith, Milena Holmgren, Michelle Kalamandeen, Guilherme Lobo, Marcelo Trindade Nascimento, Alexandre A. Oliveira, Hirma Ramirez-Angulo, Maira Rocha, Veridiana Vizoni Scudeller, Rodrigo Sierra, Milton Tirado, Geertje van der Heijden, Emilio Vilanova Torre, Manuel Augusto Ahuite Reategui, Cláudia Baider, Henrik Balslev, Sasha Cárdenas, Luisa Fernanda Casas, William Farfan-Rios, Cid Ferreira, Revnaldo Linares-Palomino, Casimiro Mendoza, Italo Mesones, Ligia Estela Urrego Giraldo, Daniel Villarroel, Roderick Zagt, Miguel N. Alexiades, Edmar Almeida de Oliveira, Karina Garcia-Cabrera, Lionel Hernandez, Walter Palacios Cuenca, Susamar Pansini, Daniela Pauletto, Fredy Ramirez Arevalo, Adeilza Felipe Sampaio, Luis Valenzuela Gamarra, and Luiz E. O. C. Aragão

Science 382 (6666), . DOI: 10.1126/science.ade2541

### Editor's summary

Use of this article is subject to the Terms of service

Science (ISSN 1095-9203) is published by the American Association for the Advancement of Science. 1200 New York Avenue NW, Washington, DC 20005. The title Science is a registered trademark of AAAS.



Indigenous societies have lived in the Amazon for at least 12,000 years. Finding evidence of these societies, however, has been greatly hampered by the density of the forest in Amazonia. Peripato *et al.* used LIDAR (light detection and ranging) surveys to identify more than 20 previously unidentified developments and then modeled the occurrence of others across the Amazon. The authors predict that between 10,000 and 24,000 ancient earthworks are waiting to be discovered. Sampling of some of the LIDAR transects revealed a consistent set of domesticated tree species associated with the developments, suggesting active forestry practices among these societies. —Sacha Vignieri

### View the article online

https://www.science.org/doi/10.1126/science.ade2541 **Permissions** 

https://www.science.org/help/reprints-and-permissions

Use of this article is subject to the Terms of service